

SEARCH

All OpenEdition



Revue géographique des pays méditerranéens / Journal of Mediterranean geography

Paleoenvironment, Geoarchaeology, Historical Geography

Palaeogeography of Ancient Lasaia (SE Crete, Greece)

The Evolution of a Harbour from the Minoan Palatial Period to Roman Times

Paléogéographie de Lasaia l'antique (Crète du sud-est, Grèce). L'évolution d'un port de la période palatiale minoenne à l'époque romaine

NIKOS MOURTZAS AND ELENI KOLAITI

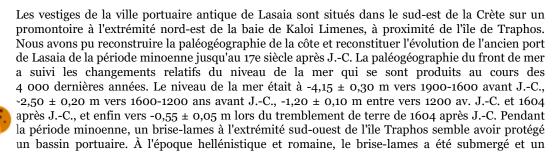
Abstracts

English Français

The remains of the Hellenistic-Roman harbour-town of Lasaia are situated in southeastern Crete on a headland at the NE end of the bay of Kaloi Limenes, while at a short distance from the shore lies the island of Traphos. The application of a geoarchaeological method allowed us to reconstruct the palaeogeography of the coast and track the evolution of the ancient harbour of Lasaia from the Minoan palatial period to Hellenistic-Roman times to the 17th century AD.

The palaeogeography of the seafront of ancient Lasaia followed the relative sea level changes that occurred during the last 4,000 years along the coast of central and eastern Crete: from a tied island connected to the mainland by a strip of land when the sea level was at 4.15 ± 0.30 m between ca. 1900 BC and ca. 1600 BC, and 2.50 ± 0.20 m bmsl between ca. 1600 BC and ca. 1200 BC, to a low promontory jutting out into the sea within a short distance from the coast of Traphos when the sea level was at 1.20 ± 0.10 m bmsl between ca. 1200 BC and AD 1604, and finally to a narrow shore opposite the island, when the sea level rose to 0.55 ± 0.05 m bmsl during the AD 1604 earthquake, which remained there for a significant period of time within the last 400 years.

During the Minoan palatial period, an artificial outer breakwater at the SW end of Traphos Island appears to have formed a protected harbour basin. In Hellenistic-Roman times, the outer breakwater had been submerged and an inner breakwater was constructed, leaving a channel between it and the island that allowed mariners to pass from the western to the eastern basin depending on the weather. In the early 17th c., the island was isolated from the mainland and provided shelter for Cretan refugees.



deuxième brise-lames intérieur a été construit, permettant la circulation des navires du bassin ouest au bassin oriental en fonction de la météorologie marine. Au début du xvII^e siècle, l'île était finalement séparée du continent, offrant un abri à des réfugiés crétois.

Index terms

Mots-clés : Lasaia antique ; Crète ; Grèce ; port minoen ; Port hellénistique-romain ; changement relatif du niveau de la mer ; paléogéographie

Keywords : Ancient Lasaia; Crete; Greece; Minoan harbour; Hellenistic-Roman harbour; relative sea level change; palaeogeography

Full text

1

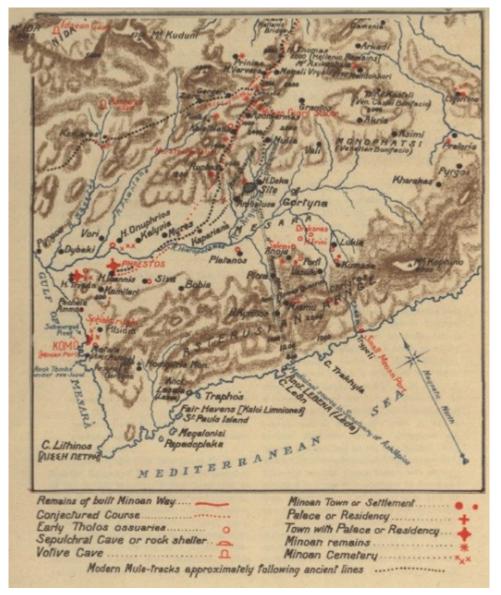
We would like to thank Prof. Christophe Morhange, Editor of Méditerranée and the anonymous reviewers for their insightful comments that greatly improved the final version of this article. Special thanks are due to Dr Marco Anzidei (INGV, National Earthquake Center, Rome) for his assistance in fieldwork. We would also like to thank Mr. Stephen Taylor, Consultant at Cambridge Assessment English, for editing the English text.

Introduction

The Kaloi Limenes Bay ('Fair Havens'), sheltered from the northern and western gales, lies below the southern foothills of the Asterousia mountain range, between the ancient town of Lebena (now Lendas) and the stormy coast of Cape Lithino. It would have been known to Minoan mariners heading towards or sailing from the harbour-town of Minoan Kommos "in the great days of Minoan sea dominion" (Evans, 1928, p. 85) (Fig. 1).

Fig. 1 - Map of the southern coast of central Crete





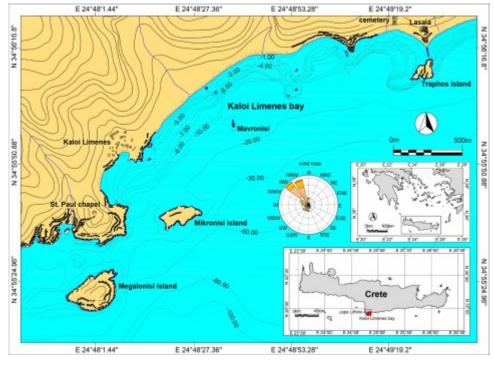
Place and location names as mentioned in the text Source: Evans, 1928

2

The very location of harbours and anchorages on the southernmost coast of Crete compelled seafarers to find alternative, well sheltered places to the east and the west (Evans 1928). Shelter from most points of the compass is provided by the offshore islands of Megalonisi, Mikronisi and Traphos, and by the high and steep cliff running towards the Lithino headland at the southernmost tip of the island (Figs. 1, 2). Flat areas and low slopes immediately surround the steep coastline on the landside. Furthermore, at all times, the barrier formed by the coastline should offer effective protection from the NW strong winds descending from the highlands of Mount Ida. However, the coast is exposed to eastern gales, although in such cases small vessels could still anchor, directly protected by the small islands (Evans, 1928) (Figs. 1, 2).

Fig. 2 - Location map of the bay of Kaloi Limenes and site wind rose diagram





Isobaths in metres

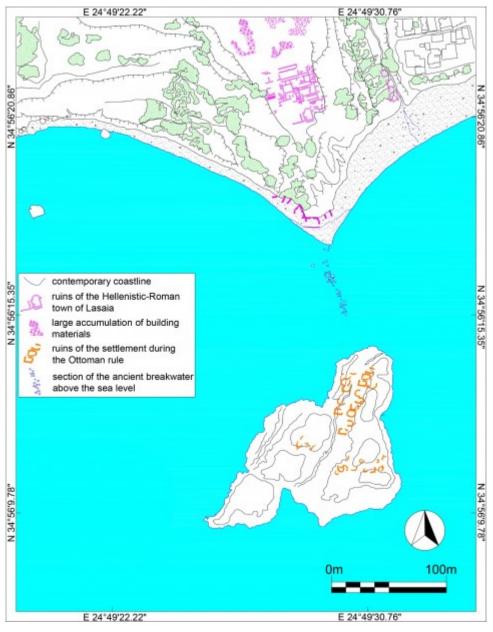
Credit: Authors

3

At the NNE end of the bay, behind the steep cliff, on the ridge that follows an (imaginary) rectilinear trajectory towards the island of Traphos, lie the ruins of the ancient town of Lasaia (Figs. 1, 2, 3, 4, 5). Epigraphic evidence suggests that Lasaia had become a dependent *polis* of Gortyn by the late 2nd c. BC (Chaniotis, 2000). Lasaia flourished during Roman times, serving as one of Gortyna's harbours. The town had a Roman coin assigned to it as *'Thalassea'* (Spratt, 1865) or *'Thalassa'* or *'Alasa'* and elsewhere as *'Alas'* (Vassilakis, 2000), which underlines its importance as a hub for seafaring.

Fig. 3 - Ancient Lasaia






Plan of the seafront as it now stands

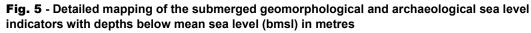
Credit: Authors

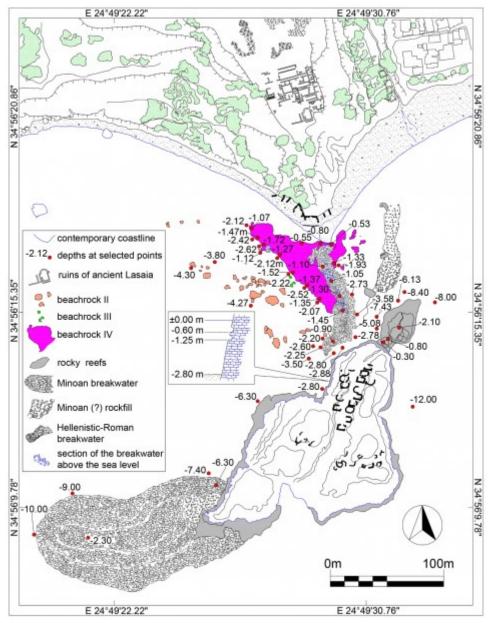
Fig. 4 - Ancient Lasaia and the island of Traphos





Lithographic print depicting the bay of Kaloi Limenes Source : Spratt, 1865





Credit: Authors

- ⁴ In AD 59, the ship carrying on St. Paul the Apostle on his journey to Rome, experiencing tough sailing conditions off the coast of Crete in the November storms, approached the bay of Kaloi Limenes. *"We moved along the coast with difficulty and came to a place called Fair Havens, near the town of Lasea"* (Acts 27.8). Yet, the harbour of Kaloi Limenes ultimately proved unsuitable for waiting out the winter, and it was decided they would make for Phoenix, a harbour better suited to their purpose. However, on their way, they were unable to cope with the extremely strong north-easterly wind blowing off the land, and *"were driven along"* (Acts 27.12-27.15).
- In the mid-19th c., between 1851 and 1853, Thomas Spratt travelled around Crete. He described Kaloi Limenes as an anchorage open to the east and southeast, and safe only in summer, suggesting that its name (Fair Havens) could be attributed to its sheltered position in comparison with other more exposed locations on the southern coast of Crete (Spratt, 1865). It was here that he came across the ruins of ancient Lasaia and an ancient causeway, stretching towards Traphos from the mainland but ultimately unconnected to it, with a passage allowing craft to transfer to either side of the bay depending on wind and sea conditions (Fig. 4). On the island, he also discovered many temporary residences of the Cretan Greeks in the area who had sought shelter there during the revolution for independence, and, close to shore on the mainland, a considerable chunk of a Roman brick wall, which he interpreted as "part of a sea defence or facing to support the embankment there" (Spratt, 1865, p. 8).



Some 70 years later, in 1924, Sir Arthur Evans arrived at the deserted beach of the bay

of Kaloi Limenes (Fig. 1). Much impressed by the absence of Minoan relics, and the abundance of remains of Roman amphorae, he commented that the entrepreneurial folk of Lasaia must have organised wine bars by the harbour, providing bountiful entertainment for the crew of St. Paul's ship (Evans, 1928, p. 85).

- 7 Archaeological excavations in ancient Lasaia have never been carried out, with the exception of a systematic survey conducted by the University of Bristol in 1971 over a large area from Ayiofaraggo to Lasaia and to Chrisostomos further to the east. The remains of the Hellenistic-Roman town of Lasaia were traced and, along with the harbour installations (the breakwater and the warehouses on the shore), presented in two plans (Blackman and Branigan, 1975, p. 29, 31). Inter alia, on the western side of the breakwater, they observed a slightly submerged slab of beachrock, and concluded that, since antiquity, the sea level had risen only so much as to erode the buildings on the shore, but that this had been insufficient to cover the breakwater fully (Blackman and Branigan, 1975). Blanc (1958), Dermitzakis (1973), and Flemming and Pirazzoli (1981) adopted this view and suggested that the sea level has remained stable since antiquity and the coastal morphology relatively unchanged over the last 2000 years. After a detailed survey of the harbour installations of ancient Lasaia and on the basis of geomorphological features along the coast of the mainland and the island of Traphos, Mourtzas (1990) and Mourtzas and Marinos (1994) concluded that during the Hellenistic-Roman period the sea level was 1 m lower than at present.
- 8 Geoarchaeological research and study of ancient ports and anchorages in the Mediterranean area allow us to better understand the way in which societies are transformed and adapt to changing coastal environments (Marriner et al., 2016). Analysis of sediment records and AMS radiocarbon dates (e.g. Kampouroglou, 1989; Pirazzoli et al., 1992; Morhange et al., 2001; Kraft et al., 2003; Marriner et al., 2008; Pavlopoulos et al., 2010; Brückner et al., 2017; Carayon et al., 2011; Hadler et al., 2013; Stock et al., 2013; Goiran et al., 2014; Flaux et al., 2017; Giaime et al., 2017; Faisse et al., 2018; Karkani et al., 2018), and archaeological (e.g. Knoblauch, 1969; Scranton et al., 1978; Hadjidaki, 1988; Galili et al., 2002; Shaw, 2006) and geophysical (e.g. Boyce et al., 2009; Keay et al., 2009; Dao, 2011; Koster et al., 2011; Papatheodorou et al., 2014) surveys are the most common methods for the reconstruction of ancient harbour environments.
- 9 In this paper, as well as in a series of relevant publications on harbour morphologies and maritime installations of the prehistoric and historic periods along the coast of Crete and the entire Aegean (Mourtzas, 1988, 2010, 2012c; Mourtzas and Kolaiti, 2013, 2017a, c, 2020; Mourtzas et al., 2016; Kolaiti and Mourtzas, 2016, 2020; Kolaiti et al., 2018; Kolaiti, 2019), we attempt to explain the interaction between human coastal activity and the Late Holocene sea level changes, as a result of the complex glacio-hydro-isostatic impacts and vertical tectonics on the sea-land interface. Coastal features, i.e. marine tidal notches and beachrock formations, allow us to define past sea levels, and precise archaeological indicators found and recorded in the narrow and wider area (Mourtzas, 2012a, b; Mourtzas and Kolaiti, 2020; Mourtzas et al., 2016) allow us to date the inferred sea levels. The palaeogeographic reconstruction of the seafront of ancient Lasaia is based on the determination of the respective sea levels and the measurement of depths of the current position of the ancient harbour installations. Finally, we demonstrate how the communities which settled in Lasaia during the Minoan and Hellenistic-Roman periods adapted the harbour installations to each specific sea level stand, and that the site was only abandoned when the sea level rise rendered the coastal morphology unfavourable for mooring and anchoring. Additionally, an important underwater find – the outer rubble mound breakwater – is presented for the first time. Its age, as inferred from the dating of the sea level during the period it was in use, reveals a unique Minoan maritime construction. It is the first Minoan harbour to be reported on the southeast coast of Crete, thus providing new evidence on the ancient seafaring and sea routes in the Aegean and, consequently, the Eastern Mediterranean.



Palaeogeography of Ancient Lasaia (SE Crete, Greece)

10

- An underwater snorkeling geological survey along the seafront of ancient Lasaia revealed many geomorphological indicators of the past sea levels, i.e. marine tidal notches and beachrocks, which were mapped using satellite images (Google Earth Pro) and highresolution orthophotos at a scale of 1:500 (Ktimatologio S.A.). During the underwater snorkelling survey, their features were recorded and depths at selected points were measured (Fig. 5). All measurements of depths were collected during calm sea conditions using mechanical methods (measuring tape and invar rod) and were repeated in three different survey periods (in May 1987, in July 1989 and update of depth measurements in August 2014). An accuracy of ± 1 cm along the vertical is routinely estimated (e.g. Antonioli et al., 2007). To account for tides, observational data were reduced for tide values at the time of surveys with respect to mean sea level, using tidal data from the Hellenic Navy Hydrographic Service for the closest tide-gauge station of Ierapetra. The effect of atmospheric pressure on the sea level was corrected using the meteorological data for the site at the time of surveys (https://www.meteo.gr/). Therefore, all depths reported herein correspond to depths below mean sea level (bmsl).
- 11 Marine tidal notches are deep undercuts in rocky, mainly carbonate, cliffs. They are formed in the intertidal zone during a period of relative sea level (rsl) stability through a complex biological, physicochemical and mechanical erosional process. The mean sea level is slightly below or at the same elevation as the notch base, which statistically during much of the tidal pattern is submerged and only slightly protrudes from the mean low water. The inward depth depends on the duration of the rsl stability period, with maximum depth at mean high water (e.g. Carobene, 1972, 2015; Higgins, 1980; Pirazzoli, 1986b; Kelletat, 1997, 2005; Furlani et al., 2011; Antonioli et al., 2015; Kolaiti, 2019).
- 12 Beachrocks are formed by the cementation of coastal sediments, including anthropogenic deposits, during periods of rsl stability (e.g. Hopley 1986; Strasser et al., 1989; Bernier et al., 1997; Plomaritis, 1999; Turner, 2005; Vousdoukas et al., 2007; Erginal and Öztürk, 2012; Mauz et al., 2015; Avcioğlu et al., 2016). Cementation takes place in the coastal zone that is bounded at the seaward end by the mean low water (i.e. the lowermost limit of the intertidal zone) and at the landward end by the uppermost limit of the swash and backwash zone (e.g. Vousdoukas et al., 2007; Desruelles et al., 2009; Vacchi, 2012; Mauz et al., 2015). Different sea level stands form distinct beachrock slabs at various elevations that correspond to different generations of а fossilized palaeoshoreline (e.g. Vousdoukas et al., 2007; Desruelles et al., 2009; Vacchi, 2012; Mauz et al., 2015). The loose, unconsolidated, sandy/sandy-gravelly sediments laid on the sea bottom between two different beachrock generations represent a period of rsl change (e.g. Desruelles et al., 2009). Fossils, organic material or archaeological remains embedded in a beachrock are a 'terminus post quem' for the beachrock formation, postdating the embedded material (Kolaiti, 2019).
- The intertidal diagenetic environment of beachrocks has been identified on the 13 adjacent coast of Messara (Gifford and Reese, 1995; Neumeier, 1998), and in other coastal locations of Crete, e.g. Ierapetra, SE Crete (Dermitzakis and Theodoropoulos, 1975), SW (Neumeier al., Damnoni, Crete et 2000), Platanias, NW Crete (Petropoulos et al., 2016).
- 14 The depths of the various beachrock generations were measured following the method suggested by Kolaiti (2019). During the underwater snorkeling survey, depths at 18 selected points of the beachrock generations were obtained, covering a length of 104 m (Fig. 5). The depth of the base and top of the seaward end of each beachrock generation was measured by mechanical methods using measuring tape and invar rod. The average depth of repeated measurements in the same beachrock generation, after correction for tide and pressure, was used in the analysis and interpretation of data. To determine the former sea level stands, the depth of the seaward base of each beachrock generation, representing the low tide of a former sea level (Kolaiti, 2019), was used. Convincing evidence in the study area is the coincidence of the depth of the base of the marine notch at 1.25 m bmsl with the depth of the seaward base of the younger beachrock generation



former sea level.

15

The ancient harbour installations were mapped using satellite images (Google Earth Pro) and high-resolution orthophotos at a scale of 1:500 (Ktimatologio S.A.). During the underwater snorkelling survey, depths were obtained at 20 selected points of the ancient structures related to the former sea levels (Fig. 5). Based on robust evidence of maritime constructions and harbour installations that were partially built below sea level throughout the microtidal Aegean Sea at some point during an extensive period from the Final Neolithic (4500 BC) to Modern times (19th c. AD), a mean elevation of the top surface of a dock, jetty or breakwater of 0.60 ± 0.30 m above the mean sea level during the period it was in use is suggested (e.g. Auriemma and Solinas, 2009; Mourtzas et al., 2016; Benjamin et al., 2017; Seeliger et al., 2017; Kolaiti, 2019). The submerged remains of buildings and other coastal structures (e.g. tanks, walls etc.) that were constructed on land and their use is not directly connected with a former sea level (i.e. fishtanks), provide only evidence of the rsl rise in a particular coast but they do not determine the precise amount of it. If the archaeological age of the ancient remains is known, then they are a 'terminus post quem' for the rsl change that certainly occured after their construction (e.g. Benjamin et al., 2017; Kolaiti, 2019).

2 - Relative sea level changes along the coast of central and eastern Crete

16

The Late Holocene history of the rsl change along the coast of Crete began 4.200 \pm 90 years ago (Lamporel *et al.*, 1979; Pirazzoli *et al.*, 1982; Mourtzas *et al.*, 2016), with the sea level 5.15 m lower than at present (Figs. 6, 7). On the Phalasarna coast (westernmost Crete), a marine notch formed that is today uplifted at +4 m above mean sea level (amsl). On the eastern coast of Crete, this sea level formed the earliest beachrock generation on the coast of Ierapetra (SE Crete) and Palaikastro (easternmost tip of Crete) and in the bay of Sitia (NE Crete), all today submerged at 6.55 \pm 0.55 m bmsl (Mourtzas *et al.*, 2016). This indicates that the eastern part of Crete has sunk by 1.40 m more than the western part (Figs. 6, 7).

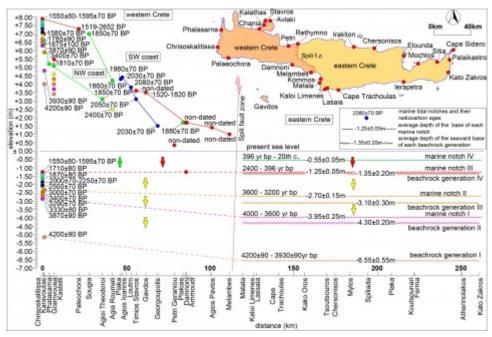
17

A paroxysmal subsidence event followed that led to the sinking of the entire island by 2.30 to 2.60 m (Figs. 6, 7). On the Chrysoskalitissa coast (westernmost part), a marine notch formed during this sea level at 2.90 m bmsl, presently uplifted at +6.30 m amsl and dated to 3870 ± 90 BP (Lamporel et al., 1979; Pirazzoli et al., 1982). On the eastern coast, a marine notch presently submerged at 3.95 ± 0.25 m bmsl and the respective beachrock generation at 4.30 ± 0.20 m bmsl have been dated to between 3900 and 3600 years before present, on the basis of archaeological sea level indicators (Mourtzas et al., 2016). The 1.10 m-difference in elevation between the geomorphological sea level indicators of the western and eastern part of the island is indicative of a higher subsidence rate of the eastern part during this period (Figs. 6, 7). In the eastern part of the island, this sea level stand remained stable for about 300 years, and its change to the next stand coincides with the wider neotectonic upheavals in the area of the South Aegean that accompanied the strong eruption of the Thera volcano around 1600 BC (for discussion of the date of eruption see e.g. McCoy and Heiken, 2000; Dimopoulou-Rethemiotaki, 2004; Sakellarakis, 2009; Hardman, 2009; Papadopoulos, 2011; Soles et al., 2017; Macdonald, 2017; Mourtzas and Kolaiti, 2017b). At the same time as the collapse of the Minoan Protopalatial period around 1600 BC, there was an abrupt change in sea level, which is dated by archaeological indicators (Fig. 6): In the bay of Kato Zakros, this change is evidenced by the brackish groundwater rise in the remains of the building, destroyed in the mature LM IA, on which the LM IB palace was constructed, and also the partial submersion of the natural harbour morphology of the bay (Mourtzas and Kolaiti, 2017b). On the coast of Minoan Mochlos, the strip of land that connected the islet with the mainland significantly narrowed after 1600 (Mourtzas et al., 2016). Moreover, the islet that offered protection from the NW winds and favoured the mooring and anchoring in the great naval establishment of Minoan Kommos was significantly reduced (Mourtzas



and Kolaiti, 2020).

Fig. 6 - Comparison between the 14C dated marine notches of the westernmost part of Crete, which formed during ten subsidence tectonic events and then uplifted during the tectonic event of $1550 \pm 80 \div 1595 \pm 70$ BP (AD 365 earthquake), and the submerged marine notches and beachrocks of the eastern part of Crete, dated using archaeological sea level indicators

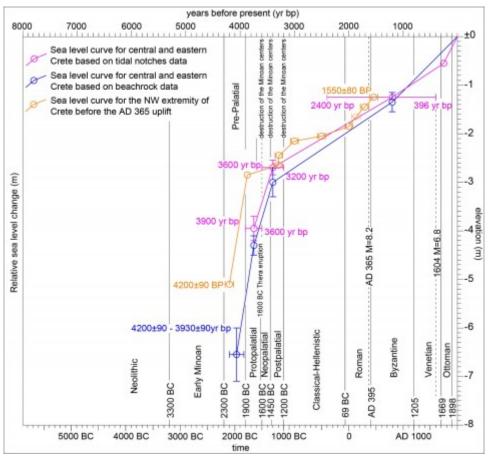


The mean depths (bmsl) and dating of the four marine notches and the corresponding beachrock generations of central and eastern Crete are shown on the right half plot. The elevations (amsl) and dating of the uplifted marine tidal notches of western Crete are shown on the upper left plot. The lower left plot indicates the depths (bmsl) of the marine notches of western Crete when the sea level on the entire island was at 1.25 ± 0.05 m bmsl. The yellow arrows indicate the subsidence of the entire island between 4200 ± 90 BP and 1595 ± 70 BP. The green arrow indicates the co-seismic uplift of the western part during the AD 365 earthquake. The red arrows indicate the subsidence of the entire island during the AD 1604. During the AD 365 earthquake, the western part of Crete separated from the eastern part along the neotectonic graben of Spili and uplifted by 9 m (after Mourtzas et al., 2016). Shown on the map of Crete (top left) are the locations of the archaeological sea level indicators and the separation of western and eastern part of Crete along the Spili fault zone (modified from Mourtzas and Kolaiti, 2020). BP: for radiocarbon dating, yr bp: years before present (indirect dating).

Credit: Authors

Fig. 7 - Relative sea level curves for western and central and eastern Crete during the Late Holocene





As deduced from beachrock data (blue line) and marine notches data (magenta line). The orange line indicates the subsidence on the NW tip of Crete before the AD 365 uplift, when the marine notch of 1550 ± 80 BP was at 1.25 ± 0.05 m bmsl (after Mourtzas, 2012a, b; Mourtzas *et al.*, 2016). Error bars indicate time and depth uncertainties. Historical periods and major catastrophic events are also reported. BP: for radiocarbon dating, yr bp: years before present (indirect dating).

Credit: Authors

18

On the western coast of Crete, the next observed sea level stand is dated to around 3400 ± 70 BP and is the result of an abrupt rsl rise of 0.50 m (Figs. 6, 7). Clear evidence is a marine notch on the Phalasarna coast, formed during a sea level 2.40 m below present and now uplifted at +5.90 m amsl (Lamporel et al., 1979; Pirazzoli et al., 1982). In the eastern part of Crete, both the marine notch observed all along the coast at 2.70 ± 0.15 m bmsl and the widespread beachrock generation at 3.10 ± 0.30 m bmsl have been dated to between 3600 and 3200 years before present on the basis of archaeological sea level indicators (Mourtzas et al., 2016; Mourtzas and Kolaiti, 2017b, 2020) (Figs. 6, 7). This 400 year-period coincides with the Minoan Neopalatial period. This sea level stand is evidenced by the brackish groundwater rise in the archaeological remains and the water supply installations of the New Palace of Kato Zakros (N. Platon, 1974; L. Platon, 2004, 2010), as well as the entire submersion of the natural harbour morphology on the sea front of the Minoan settlement (Mourtzas and Kolaiti, 2017b). The change to the next sea level stand is connected with the demise of the Minoan centres of Crete and can be attributed to the destructive co-seismic tectonic events between 1225 and 1175 BC (Mourtzas and Kolaiti, 2017b). Around 1200 BC, the flourishing harbour of Kommos was abandoned, when the islet in front of Kommos settlement was entirely submerged, thus no longer protecting the coast from the winds. Similarly, the end of the settlement of Mochlos is placed around 1250 BC (Brogan and Smith, 2011), when the narrow strip of land that linked the islet of Mochlos with the mainland during the Bronze Age was also entirely submerged. On the western coast of Crete, the marine notches that formed during a sea level 2.50 m lower than at present between 3330 ± 80 BP and 3290 ± 70 BP (Lamporel et al., 1979) seem to be consistent with the corresponding sea level of the eastern part dated to between 3600 and 3200 years before present (Mourtzas et al., 2016) (Figs. 6, 7).



After 3290 ± 70 BP, seven successive paroxysmal tectonic events resulted in the westernmost coast of Crete subsiding by totally 1.20 m. The sea level rose to 1.25 m lower

than at present between 1880 ± 70 and 1595 ± 70 BP (Lamporel et al., 1979; Mourtza et al., 2016) (Figs. 6, 7). Six marine notches with a difference in elevation of 0.20 m between them were formed during this extended period, from the end of the Minoan period (1200 BC) to the Roman domination of the island (late 1st c. AD). The notch datings (Lamporel et al., 1979) clearly indicate a repetition of the vertical tectonic movements every 400 years approximately for the three earliest events and every 150 years approximately for the three most recent. During the same period, the eastern part of the island subsided to almost the same extent as the western part. Both the marine notches observed all along the eastern coast at 1.20-1.30 m bmsl and the corresponding beachrock generations at 1.35 ± 0.20 m bmsl determine a sea level stand at 1.25 ± 0.05 m bmsl (Figs. 6, 7). Based on archaeological sea level markers and historical sources, this sea level stand is dated to the period between 400 BC and AD 1604 (Mourtzas, 2012a, b; Mourtzas et al., 2016). Robust evidence is provided for the following (Fig. 6): the submerged Classical temple of Samonio Athena at Cape Sidero, the Hellenistic and Roman harbours of Chersonisos, Ierapetra and Lasaia, the Roman fish tanks and other maritime installations along the coast of eastern Crete, and the Byzantine and Venetian coastal installations at Elounda and Rethymno (Blackman and Branigan, 1975; Mourtzas, 1990; Mourtzas and Marinos, 1994; Mourtzas and Kolaiti, 2017b). According to historical sources, the AD 1604 paroxysmal event resulted in a rsl rise of 0.70 m (Mourtzas, 2012a, b).

20

- When the sea level was at 1.20 ± 0.10 m bmsl, Crete was shocked by the severe earthquake of July 21, AD 365 (Pirazzoli, 1986a; Guidoboni et al., 1994). This seismic event split the island into two parts along the neotectonic graben of Spili (Figs. 6, 7). The uplifted marine notches at 1.00 ± 0.15 m amsl on the Melambes coast (S Crete, easternmost tip of the western tectonic block) and at 0.35 ± 0.05 m amsl on the Petri Geraniou coast (N Crete, easternmost tip of the western tectonic block) both dated around AD 360, and the submerged Roman fish tanks and the related geomorphological features on the Messara coast (S Crete, westernmost tip of the eastern tectonic block) and the slipway on the Rethymno coast (N Crete, westernmost tip of the eastern tectonic block) precisely define a NW-SE trending tectonic boundary, which separates the western from the eastern part of Crete and corresponds to the neotectonic graben of Spili and its north and south prolongation (Fig. 6). As a result of the AD 365 earthquake, the westernmost coast of the island uplifted by 9.15 ± 0.20 m amsl and tilted north-eastwards (Laborel et al., 1979; Pirazzoli et al., 1982; Pirazzoli 1986a; Mourtzas, 1990; Mourtzas et al., 2016). Geomorphological and precise archaeological sea level indicators east of Spili graben such as the Roman fish tanks (Mourtzas, 2012a, b) clearly demonstrate that the sea level remained stable at 1.25 ± 0.05 m bmsl after the AD 365 earthquake (Mourtzas, 2012a, b). Based on historical reports (Buondelmonti, 1415; Spratt, 1865), (Mourtzas, 2012a, b) concluded that the submersion of the Roman (ca. AD 1-400) fish tanks in Matala Bay and of the entire eastern Crete occurred at some time between 1415 and 1865 and attributed the coastal subsidence to the 1604 earthquake (Mourtzas et al., 2016).
- 21
- The tidal notch at 1.25 ± 0.10 m bmsl on the south coast of western Crete (Damnoni) and the youngest beachrock generation with the ruins of the AD 365 earthquake embedded in it (Phalasarna, ancient harbour entrances) at 1.25 ± 0.15 m bmsl, which is steadily observed throughout the western part of the island, clearly indicate that the 1604 subsidence applies to the entire island. The submerged Venetian slipway on the Rethymno coast at 1.55 m bmsl and the inundated floors of the Venetian quarries of Koumpes, Stavros, Kalathas and Agioi Apostoloi on the north coast of western Crete (Fig. 6) suggest that the sea level formed after the AD 365 co-seismic uplift remained stable until the late Venetian period. The western part of Crete sunk uniformly along with the eastern part during the 1604 earthquake (Mourtzas *et al.*, 2016) (Figs. 6, 7).

22



The 1604 paroxysmal event resulted in an rsl rise of 0.70 m (Mourtzas, 2012a, b). A marine notch recorded all along the eastern coast at 0.45-0.65 m bmsl determines a sea level stand at 0.55 ± 0.05 m bmsl and also provides an estimate of the 1604 co-seismic subsidence of the island. The submerged salt pans of Poros Eloundas, the slipway of Avlaki at Chania peninsula and the millstone quarry near Palaeochora (Fig. 6), all dated

after 1604 (Makrakis 2006; Mourtzas *et al.*, 2016; Antonioli *et al.*, 2017, respectively), allow us to date this sea level stand to the 17th c. (Mourtzas *et al.*, 2016). The last change in sea level to its current position happened at some time before 1924 (Mourtzas *et al.*, 2016) (Figs. 6, 7).

3 - Description of ancient Lasaia and its seafront

3.1 - The ancient harbour-town

- ²³ The Minoan occupation in the wider area is mainly limited to a small farmstead on the height of the headland, west of Kaloi Limenes village, which may have seen some occupation in Middle Minoan times, and to four tholoi of the Early Minoan period east and west of ancient Lasaia (Blackman and Branigan, 1975). Although no trace of a related Minoan settlement was found there, the presence of the tholoi suggests an earlier Minoan occupation of the site located near a well-known source of low-grade copper and with a beach suitable for the landing of the small boats (Blackman and Branigan, 1975).
- ²⁴ The ridge of the small headland facing the island of Traphos is separated from the coastal zone by a 35 m-high steep cliff, forming a 20 m-wide sandy-pebble shore at its foot and a narrow smooth rising strip at its top (Figs. 1, 2, 3, 5, 8a, 9). The ancient town developed on the ridge, occupying an area of 25,000 m², bounded on the east by a deep ravine and on the west by a steep slope dipping towards SW.




Fig. 8



(a) Aerial view of ancient Lasaia and the island of Traphos from the SW. (b, c) Views of the Hellenistic-Roman inner breakwater and Traphos from the North. (d, e, f) Underwater views of the Minoan outer breakwater at the SW edge of Traphos island. (g) Underwater view of the submerged Hellenistic inner breakwater. (h) The two submerged tidal notches on the underwater portion of the fault plane on Traphos. (i, j) The tidal notch at 1 m to 1.20 m bmsl on the boulders of the inner breakwater. (k) The submerged younger beachrock generation (IV). (I) The intermediate coarse beachrock (III) that underlies beachrock (IV), west of the inner breakwater.

Source: Photo a: https://www.tripinview.com/en, photos b, c, d, e, f, g, h, I, j, k, I: Nikos Mourtzas

Fig. 9 - Satellite image of the seafront of ancient Lasaia



Source : Map data: Image © 2020 Google Earth Pro, European Space Imaging, date of image: 22.07.2015, accessed 15.5.2018

- ²⁵ The earliest finds of the settlement date to the end of the 4th c. mid-3rd c. BC; the town flourished until the Late Roman period (late 5th c. AD). Lasaia was most likely dependent on Gortyna, initially the capital of the Roman senatorial province of Crete and Cyrenaica and later of the province of Crete. Its economy was connected with the stone quarries and deposits of copper and other minerals in the neighbouring area of Chrisostomos. The harbour installations of Lasaia coupled with its location suggest that it served as a harbour-town on the exposed south coast of Crete, home to from 400 to 500 people (Blackman and Branigan 1975, p. 36).
- 26

Remains of at least five large buildings, probably warehouses, are located on the shore. The walls of the warehouses were made of rubble and irregular stone blocks bound with mortar, parts of which are still standing up to a height of 3 m to 4 m. The back of the walls touches the rocky slope, whereas the seaward side is completely or partially eroded. The interior of the warehouses is filled with fallen materials from the eroded cliff. Remains of buildings were also found in the ravine, at the foot of the eastern slope of the cliff (Figs. 3, 5). On the top of the headland, there are clear traces of buildings, among them a church with a large apse, a nave and two aisles, a group of buildings that were presumably the houses of merchants, a temple, a complex building with a courtyard and other constructions such as a cistern lined with mortar, which was supplied with water by an aqueduct tracing about 600 m to the east to its source (Blackman and Branigan, 1975). The Hellenistic acropolis was behind and above the town to the north, on a flat-topped hill with steep slopes (Figs. 3, 5). The Classical to mid-Hellenistic cemetery was located west of the ancient town (Fig. 2). Further north, an undefined number of tombs were most likely used during the Roman period. A small Hellenistic-Roman farmstead overlooking Lasaia was found on a raised knoll NNW of the ancient town (Blackman and Branigan, 1975).

3.2 - The seafront and the ancient harbour works



Traphos is a small elongated island composed of marble, with a 215 m long axis oriented NE-SW, a 130 m short axis and a maximum elevation of 22 m. It is crossed by a fault plane in a NE-SW direction dipping towards the west with a visible throw of 7 m that separates the elevated eastern part of the island from the western part. The distance between the island and the nearby shore is about 100 m at its narrowest point. A submerged reef about 50 m long, with its top at 0.30 m to 2.10 m bmsl is the NE submarine extension of the island. A slightly inclined, up to 10 m-wide, rocky shelf located at 1 m bmsl surrounds the island and ends at a steep rocky cliff which plunges into the seafloor at the depths of 6 m and 12 bmsl, west and east of the island, respectively (Figs. 5, 9).

- At the SW edge of the island, a rockfill 142 m long, 77 m wide and 7.50 m high, composed of boulders up to 2 m in diameter, forms an artificial breakwater ('outer breakwater') prolonging the island towards the west. The top of the rockfill is at 2.30 m bmsl and its base reaches 10 m bmsl (Figs. 5, 8d, e, f, 9).
- A second breakwater ('inner breakwater') 96 m long and up to 11 m wide, composed of boulders up to 2.50 m in diameter, is observed between the island and the nearby coast. It runs for 76 m towards SSE, with its top at 1.10 m to 1.30 m bmsl. In its central section, at least 30 boulders protrude from the sea. It then turns SW for 20 m and is entirely submerged at 1 m bmsl, leaving a channel 12 m wide and 2.90 m deep between its southern end and the northern coast of the island (Figs. 5, 8a, b, g, 9). The eastern part of the breakwater is founded on a nearly flat surface 40 m wide, at a mean depth of 3 m bmsl and ending in a slope that appears to be covered by a protective rockfill. Between the rockfill and the NE undersea extension of the island, there is a 20 m-wide channel with a maximum depth of 8.40 m bmsl (Figs. 5, 9).

4 - Geomorphological and archaeological indicators of the rsl change

4.1 - Geomorphological indicators

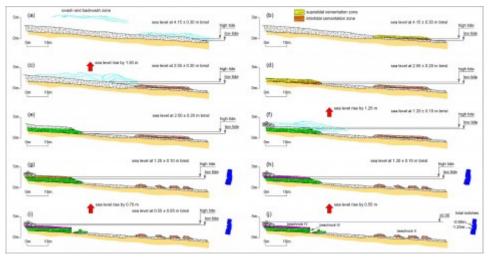
30

On the coast of Kaloi Limenes, 2.3 km west of Lasaia, Mourtzas (1990) identified three submerged marine tidal notches with their base at 0.50 m, 1.10 m and 3.70 m bmsl. At a distance of 12 km further east, around the limestone cape of Trachoulas, three submerged notches were also identified. On the western cliff of the cape, these are observed at 0.50 m, 1.10 m and 3.90 m bmsl and on the eastern cliff at 0.40 m and 1.10 m bmsl, while a broad marine terrace was identified between the depths of 3.10 m and 4.0 m bmsl. The three notches were also observed at Tripiti Cape, 1.5 km further east, with their base at 0.50 m, 1.30 m and 3.70 m bmsl.

31

Two submerged marine tidal notches run along the underwater portion of the fault plane on Traphos Island, with their base at 0.60 m and 1.25 m bmsl. The deeper notch is also incised in the boulders of the inner breakwater with its base at 1.20 m bmsl and an opening of 0.40 m (Figs. 5, 8h, i, j, 10).







(a) Cross-section of the relatively protected, microtidal, western coast of the strip of land consisting of sand and pebbles. (b) When the sea level was at 4.15 ± 0.30 m bmsl, the beachrock generation (II) was cemented in the intertidal and supratidal zones. (c) A rsl rise of 1.65 m sunk the earliest beachrock generation (II). (d) In the intertidal and supratidal zones of the new sea level at 2.50 ± 0.20 m bmsl, the new beachrock generation (III) was covered was formed. (e) As a result of the constant supply of sediments, a large part of beachrock slab (III) was covered

by a layer of sand and pebbles. (f) The sea level rose by 1.30 m and, at the new sea level stand, the Hellenistic inner breakwater was constructed. (g, h) In the intertidal and supratidal zones of the new sea level stand at 1.20 ± 0.10 m bmsl, beachrock (IV) was cemented over beachrock (III), incorporating the boulders of the Hellenistic inner breakwater. The tidal notch at 1.20 m bmsl was incised on the fault plane of Traphos and on the boulders of the inner breakwater. (i) The sea level rose by 0.70 m at 0.55 ± 0.05 m bmsl forming the tidal notch of 0.60 m bmsl on the fault plane of Traphos. (j) After the recent rsl rise by 0.55 m, the sea level shifted to its current stand. The tidal notches and the three beachrock generations submerged below the sea level. The earliest beachrock (II) was eroded and broken into large pieces over time. The depths of the base of the tidal notches and the seaward base of the beachrock generations correspond - with minor deviations - to the mean sea levels of 4.15 \pm 0.30 m, 2.50 \pm 0.20 m, 1.20 \pm 0.10 m and 0.55 \pm 0.05 m bmsl, during which they were formed.

Credit: Authors

- ³² On the sandy beach of Kaloi Limenes, an 800 m long beachrock generation has developed. It has a width of 30 m to 55 m and a thickness of 1.10 m to 1.20 m at its seaward end. The average of seven depth measurements at the top and base all along the length of the formation is 3.30 ± 0.15 m and 4.40 ± 0.30 m, respectively.
- ³³ Three distinct beachrock generations have developed along the seafront of ancient Lasaia (Figs. 5, 8k, l, 9, 10). Remnants of the earliest and deepest generation (II) appear up to a depth of 3.80 m to 4.30 m bmsl. The intermediate and coarse generation (III) underlies the younger beachrock generation (IV) and can only be seen west of the inner breakwater. It is up to 1 m thick with a seaward base at 2.40 m to 2.60 m bmsl. The younger beachrock generation (IV) is 0.20 m thick and its seaward base is at 1 m to 1.30 m bmsl. A number of Hellenistic and Roman potsherds and the boulders of the base of the inner breakwater have been embedded in it (Figs. 5, 8k, l, 9). The cementation process and evolution of the three beachrock generations in relation to the rsl rise are shown on Fig. 10.

4.2 - Archaeological markers

34

The following archaeological sea level indicators were identified in the study area: (a) the two submerged breakwaters; that is, the outer rockfill on the SW edge of Traphos Island with its upper surface at 2.30 m bmsl, and the inner rockfill between the island and the nearby coast with its upper surface at 1 m bmsl, (b) the submerged walls on the shore at 0.10 m bmsl, and (c) the submerged base of a tank coated with mortar, now located at 0.55 m bmsl between the shore and the inner breakwater (Figs. 5, 8d, e, f, g, 9).

5 - Interpretation and discussion

- ³⁵ In the narrow and wider coastal area of ancient Lasaia, the three marine notches and beachrock generations clearly determine four distinct sea level stands during which the geomorphological features were formed.
- ³⁶ The deepest marine notch on the rocky limestone cliff of Kaloi Limenes and the corresponding deepest notch at Trachoulas and Tripiti Cape at 3.85 ± 0.20 m bmsl, as well as the deepest beachrock generation at 4.40 ± 0.30 m bmsl, identify a mean sea level during which they were formed of 4.15 ± 0.30 m.
- The intermediate beachrock generation at 2.40 m to 2.60 m bmsl, which borders the inner breakwater of the ancient harbour, determines a second sea level at 2.50 ± 0.20 m bmsl.
- The intermediate submerged marine tidal notch on the Kaloi Limenes coast and Trachoulas and Tripiti Cape, the deepest notch on the rocky cliff of Traphos and on the boulders of the inner breakwater at 1.10 m to 1.30 m bmsl, and the younger beachrock generation with intergrated boulders of the inner ancient breakwater at 1.25 m bmsl, determine a third sea level stand at 1.20 ± 0.10 m bmsl.



Finally, the marine tidal notch on the Kaloi Limenes coast, Trachoulas and Tripiti Cape and Traphos Island at 0.50 m to 0.60 m bmsl identifies a younger sea level at 0.55 ± 0.05 m bmsl.



The four sea level stands identified in the – wider and narrow - study area at 4.15 ± 0.30 m, 2.50 ± 0.20 m, 1.20 ± 0.10 m and 0.55 ± 0.05 m bmsl are consistent with

the sea level stands that have been determined throughout the entire central and eastern coast of Crete (Figs. 6, 7), as detailed in section 3 above.

The dating of the above sea level stands can be indirectly deduced from the comparison of their elevations with the functional elevation of the coastal archaeological markers at 35 locations throughout the coast of Crete (Mourtzas, 2012a, b; Mourtzas *et al.*, 2016; Mourtzas and Kolaiti, 2017b, c). As previously mentioned in section 3 above, the earlier sea level stands at 4.15 ± 0.30 m and 2.50 ± 0.20 m bmsl have been linked to the Minoan Protopalatial (1900-1600 BC) and the Neopalatial (1600-1450 BC) periods, respectively. The relative change to the next sea level at 1.20 ± 0.10 m bmsl occurred between 1200 BC and the 4th c. BC. This sea level stand is definitely associated with characteristic ancient coastal installations throughout the coast of central and eastern Crete that were constructed and used during the Classical, Hellenistic, Roman, Byzantine and Venetian periods. According to historical sources, an rsl rise of 0.70 m can be attributed to the paroxysmal event of AD 1604. The rsl rise by 0.55 m occurred at some time during the next 320 years and definitely before the early 20th c. (Mourtzas, 2012a, b; Mourtzas *et al.*, 2016; Mourtzas and Kolaiti, 2017b, c).

6 - Palaeogeographic reconstruction of the seafront of ancient Lasaia

42

41

The palaeogeographic reconstruction of ancient Lasaia and Traphos Island is deduced from the rsl changes and their impact on the coastal morphology and the sea-land interaction over time, as detailed in section 3 above.

6.1 - Middle and Late Bronze Age

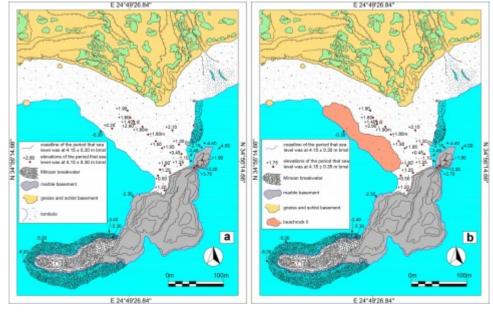
6.1.1 Protopalatial period (ca. 1900 - ca. 1600 BC)

43

Palaeogeographic evidence of the earlier phase of the seafront of ancient Lasaia is provided by the sea level at 4.15 ± 0.30 m bmsl, which is dated to the period between 1900 BC and 1600 BC. During this sea level, the earliest beachrock generation (II) formed, today observed west of the inner breakwater at 3.80 m to 4.30 m bmsl. The extent of the beachrock combined with the bathymetry of the seafloor suggests that the shore was 80 m wider than at present and the island was attached to the mainland by a strip of land consisting of beach materials, with a maximum elevation of 2 m and an average width of 150 m (Fig. 11a). A protective rockfill was placed at the eastern side of the strip. The beachrock (II) was cemented on the western side of the strip (Figs. 10a, b, 11b). At the same time, the top of the rockfill at the SW edge of Traphos stuck out 1.70 m from the then sea level (Fig. 11a, b).

Fig. 11 - Palaeogeographic reconstruction of the seafront of ancient Lasaia between 1900 BC and 1620 BC





The sea level was at 4.15 ± 0.30 m below mean sea level (bmsl). The coastal morphology before (a) and after (b) the formation of the earliest beachrock generation (II)

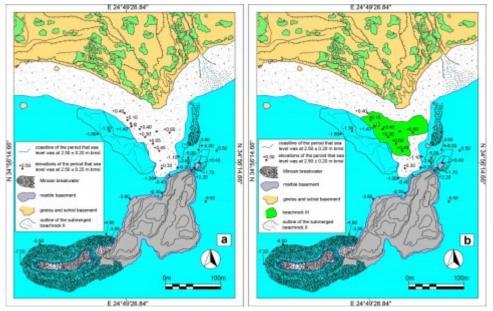
Credit: Authors

6.1.2 Neopalatial period (ca. 1600 - ca. 1450 BC) to the end of the Postpalatial period (ca. 1200 BC)

44

The abrupt rsl rise by 1.65 m around 1600 BC shifted the sea level to 2.50 ± 0.20 m bmsl and is associated with the wider neotectonic upheavals in the area of the southern Aegean that accompanied the strong eruption of the Thera volcano. As a result, the coastline receded for 15 m, the earlier beachrock generation (II) submerged, the average width of the strip of land reduced to 100 m and, probably, its southern end slightly submerged, thus separating the island from the mainland (Fig. 12a).

Fig. 12 - Palaeogeographic reconstruction of the seafront of ancient Lasaia between 1620 BC and 1200 BC



The sea level was at 2.50 ± 0.20 m bmsl. The coastal morphology before (a) and after (b) the formation of the intermediate beachrock generation (III)

Credit: Authors





The sandy pebble deposits in the central part of the strip were cemented forming the intermediate beachrock generation (III) (Figs. 10c, d, e, 12b). The top of the rockfill at the SW edge of Traphos still protruded 0.40 m above the then sea level, which remained at 2.50 ± 0.20 m bmsl until 1200 BC (Mourtzas *et al.*, 2016; Mourtzas and Kolaiti, 2017b). The subsequent rsl rise of 1.30 m most likely occurred at the end of the Late Bronze Age.

Then, a great number of sites in the Aegean and the Eastern Mediterranean were partly or totally destroyed over a 50-year period as a result of seismic events (e.g. Nur and Cline, 2000; Nur and Burgess, 2008; Jusseret *et al.*, 2013; Mourtzas and Kolaiti, 2020) or a combination of human and natural events, such as internal rebelions, climate change, drought and mainly earthquake storm, which caused systems collapse and brought the Late Bronze Age to an end (Cline, 2014).

46

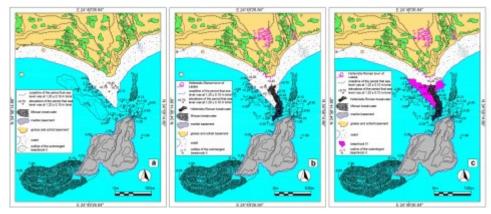
Although the archaeological survey does not so far provide sufficient evidence to support the existence of a Minoan settlement during the Middle and Late Bronze Age in Lasaia, the manmade rockfill at the SW edge of Traphos, which stuck out from the then sea for a length of 130 m, thus shaping a safe anchorage, combined with the exploitation of the copper minerals and the Minoan burial remains on the headland, allow us to hypothesise another prehistoric harbour on the southern coast of Crete.

6.2 - Hellenistic and Roman periods

47

At the end of 4th c. BC to mid-3rd c. BC, the harbour-town of Lasaia was established on the coast opposite Traphos, while the sea level was at 1.20 ± 0.10 m bmsl. At that time, the shore was 35 m wide, the sandy spit extended 85 m into the sea and its southern end was 35 m away from the rocky coast of Traphos Island. The intermediate beachrock generation (III) was overlaid by coastal deposits and the top of the outer breakwater had submerged at 1 m bmsl, no longer providing protection from the south winds (Fig. 13a).

Fig. 13 - Palaeogeographic reconstruction of the seafront of ancient Lasaia between 1200 BC and 1604 AD



The sea level was at 1.20 \pm 0.10 m bmsl. The coastal morphology before (a, b) and after (c) the formation of the intermediate beachrock generation (IV)

Credit: Authors

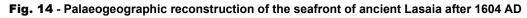
- ⁴⁸ The rockfill of the inner breakwater was then constructed, leaving a wide channel between the end of it and the island to allow the safe passage of vessels, depending on the wind (Fig. 13b). However, the harbour, being exposed to SW winds, was not safe. Since the eastern basin was perilous for boats due to the rocky reefs, vessels would mostly approach the western harbour basin. It provided protection against the NE winds. When the wind was blowing from the SW, vessels would cross the channel towards the eastern harbour basin taking great care to avoid the shallow rocks. Despite the inherent dangers, the harbour of Lasaia was the safest anchorage on the extremely exposed southeastern coast of Crete.
- ⁴⁹ During this sea level, the coastal deposits on both sides of the inner breakwater were cemented and formed the younger beachrock generation (IV), which also intergrated the boulders of the rockfill (Figs. 10f, g, h, 13c).

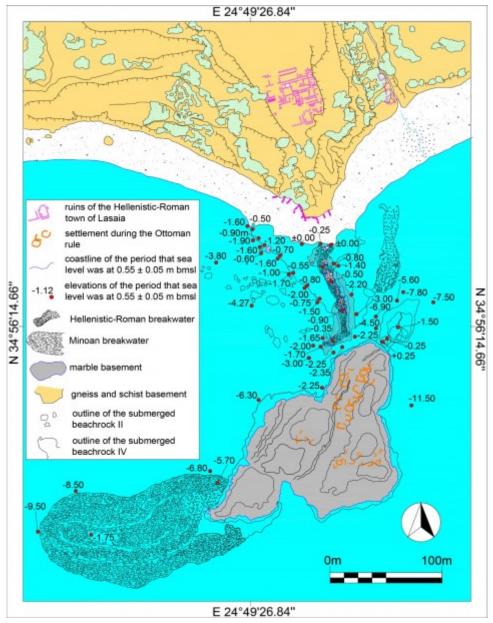
6.3 - Venetian and Ottoman periods

0

According to historical evidence, the next change in sea level occurred between 1440 and 1865, most likely during the strong earthquake of 1604. The sea level rose to

 0.55 ± 0.05 m bmsl, the shoreline further receded, the beachrock generation (IV) and the inner breakwater submerged at 0.50 m to 0.80 m bmsl (Fig. 10i), with the island becoming completely isolated from the mainland (Fig. 14). The settlement on Traphos, which provided shelter to natives from the persecution of the Ottoman conquerors, is attributed to this period (Blackman and Branigan, 1975, p. 34, 35).





The sea level was at 0.55 ± 0.05 m bmsl Credit: Authors

Conclusions

51

The relatively protected coastal morphology of ancient Lasaia on the inhospitable – to shipping – southeastern coast of Crete, seems to have provided shelter for ships since the end of the Early Bronze Age, prior to their sailing around Cape Lithino and heading towards the harbour-town of Kommos (Messara Gulf).

The coastal morphology of the headland facing the rocky island of Traphos has



systematically changed following the significant changes in sea level over the last



4000 years: from a tied island connected to the mainland by a strip of land when the sea level was at 4.15 ± 0.30 m and 2.50 ± 0.20 m bmsl, to a low promontory protruding into the sea at a short distance from the coast of Traphos when the sea level was at 1.20 ± 0.10 m bmsl, and finally to a narrow shore opposite the island when the sea level was at 0.55 ± 0.05 m bmsl.

Palaeogeography of Ancient Lasaia (SE Crete, Greece)

- ⁵³ Since the Bronze Age, the diversity of the infrastructures reflects both the technological progress and the human needs over time. Technical measures to ensure access, mooring and anchoring of vessels seem to have been adapted to sea level changes. A rockfill that was dumped at the SW edge of Traphos Island was the outer breakwater during the Minoan palatial period. It protected the harbour basin from the SW winds, while the strip of land was a shield against the NE winds. It is the first Minoan harbour to be reported on the southeastern coast of Crete, thus providing new evidence on the Minoan maritime constructions as well as the ancient seafaring and sea routes in the Aegean.
- ⁵⁴ The inner breakwater was constructed during the Hellenistic-Roman periods, when the outer breakwater had been submerged and the western harbour basin was no longer safe due to its exposure to the SW winds. The channel between the end of the inner breakwater and the island allowed mariners to pass from the western to the eastern basin, depending on the weather.
- ⁵⁵ As a result of the rsl rise at the beginning of the 17th c., the ancient harbour installations and the coastal morphology were submerged, isolating the island from the mainland. Traphos provided shelter for the Cretan refugees from the Ottoman conquerors.

Bibliography

Acts, English Standard Version (ESV) Paul Sails for Rome, 27, 1-12. https://www.biblegateway.com/. Accessed 15 May 2018.

Acts, English Standard Version (ESV) The Storm at Sea, 27, 13-15. https://www.biblegateway.com/. Accessed 15 May 2018.

Antonioli, F., Anzidei, M., Lambeck, K., Auriemma, R., Gaddie, D., Furlani, S., Orru, P., Solinas, S., Gaspari, A., Karinja, S., Kovacic, V., and K. Surace. 2007. Sea-level change during the Holocene in Sardinia and in the northeastern Adriatic (central Mediterranean Sea) from archaeological and geomorphological data. *Quaternary Science Reviews* 26:2463-2486. DOI : 10.1016/j.quascirev.2007.06.022

Antonioli, F., Lo Presti, V., Rovere, A., Ferranti, L., Anzidei, M., Furlani, S., Mastronuzzi, G., Orru, P.E., Scicchitano, G., Sannino, G., Spampinato, C.R., Paglirulo, R., Deiana, G., de Sabata, E., Sansò, P., Vacchi, M., and A. Vecchio. 2015. Tidal notches in the Mediterranean Sea: a comprehensive analysis. *Quaternary Science Reviews* 119:66-84.

Antonioli, F., Mourtzas, N., Anzidei, M., Auriemma, R., Galili, E., Kolaiti, E., Lo Presti, V., Mastronuzzi, G., Sicchitano, G., Spampinato, C., Vacchi, M., and A. Vecchio. 2017. Millstones quarries along the Mediterranean coast: Chronology, morphological variability and relationships with past sea levels. *Quaternary International* 439:102-116.

Auriemma, R., and E. Solinas. 2009. Archaeological remains as sea level change markers: A review. *Quaternary International* 206:134-146. DOI: 10.1016/j.quaint.2008.11.012

Avcioğlu, M., Yiğitbaş, E., and A.E. Erginal. 2016. Beachrock formation on the coast of Gökçeada Island and its relation to the active tectonics of the region, northern Aegean Sea, Turkey. *Quaternary International* 401:141-152

Benjamin, J., Rovere, A., Fontana, A., Furlani, S., Vacchi, M., Inglis, R.H., Galili, E., Antonioli, F., Sivan, D., Miko, S., Mourtzas, N., Felja, I., Meredith-Williams, M., Goodman-Tchernov, B., Kolaiti, E., Anzidei, M., and R. Gehrels. 2017. Late Quaternary sea-level changes and early human societies in the central and eastern Mediterranean Basin: An interdisciplinary review. *Quaternary International* 449:29-57.

Bernier, P., and R. Dalongeville. 1996. Mediterranean coastal changes recorded in beach-rock cementation. *Zeitschrift für Geomorphologie NF Suppl.-Bd* 102:185-198.

Bernier, P., Guidi, B.J., and E.M. Bottcher. 1997. Coastal progradation and very early diagenesis of ultramafic sands as a result of rubble discharge from asbestos excavations (northern Corsica, western Mediterranean). *Marine Geology* 144:163-175.

Blackman, J.D., and J. Branigan. 1975. An archaeological survey on the south coast of Crete between Ayiofarango and Chrisostomos. *Annual of the British School at Athens* 70:17-36. DOI: 10.1017/S006824540000650X

Blanc, J.J. 1958. Recherches geologiques et sedimentologiques -Resultas scientifiques des campagnes de la Calypso, III. *Annales de l'Institut Océanographique* 34:157-211.



Boyce, J.I., Reinhard, E.G., and B.N. Goodman. 2009. Magnetic detection of ship ballast deposits and anchorage sites Roman harbour, Caesarea Maritima, Israel. *Journal of Archaeological Science* 36:1516-1526.

Brogan, T.M., and K.A.R. Smith. 2011. The Mochlos region in the LM III period. In Soles, S.J., and C. Davaras C (Eds), *Mochlos IIC: Period IV, The Mycenaean Settlement and Cemetery: The Human Remains and Other Finds*, ed. INSTAP Academic Press, 149-163. Philadelphia.

Brückner, H., Herda, A., Kerschner, M., Müllenhoff, M., and F. Stock. 2017. Life cycle of estuarine islands - From the formation to the landlocking of former islands in the environs of Miletos and Ephesos in western Asia Minor (Turkey). *Journal of Archaeological Science: Reports* 12:876-894. DOI : 10.1016/j.jasrep.2016.11.024

Carayon, N., Marriner, N., and C. Morhange. 2011. Geoarchaeology of Byblos, Tyre, Sidon and Beirut. *Rivista di Studi Fenici* 1:45-55.

Carobene, L. 1972 Osservazioni sui solchi di battente attuali e antichi nel Golfo di Orosei in Sardegna. *Memorie Società Geologica Italiana* 19:641-649.

Carobene, L. 2015. Marine notches and sea-cave bioerosional grooves in microtidal areas: examples from the Tyrrhenian and Ligurian coasts-Italy. *Journal of Coastal Research* 31 (3):536-556. DOI : 10.2112/JCOASTRES-D-14-00068.1

Chaniotis, A. 2000. Hellenistic Lasaia (Crete): a dependent polis of Gortyn. New epigraphic evidence from the Asklepieion near Lasaia. *Eulimene* 7:55-56.

Cline, H.E. 2014. 1177 B.C.: The Year Civilization Collapsed, ed. Princeton University Press Princeton and Oxford.

Dao, P. 2011. Marine geophysical and geomorphic survey of submerged Bronze Age shorelines and anchorage sites at Kalamianos (Korphos, Greece). MSc Thesis Paper 6310, McMaster University.

Dermitzakis, M.D. 1973. Recent tectonic movements and old strandlines along the coasts of Crete. *Bulletin of the Geological Society of Greece* X (I):48-64.

Dermitzakis, M., and D. Theodoropoulos. 1975. Study of beach-rocks in the Aegean Sea: Observations on occurences in SE Crete, Rhodes and Metopi. *Annales géologiques des pays helléniques* 26:275-305.

Desruelles, S., Fouache, É., Ciner, A., Dalongeville, R., Pavlopoulos, K., Kosun, E., Coquinot, Y., and J.L. Potdevin, J.L. 2009. Beachrocks and sea level changes since Middle Holocene: comparison between the insular group of Mykonos-Delos-Rhenia (Cyclades, Greece) and the southern coast of Turkey. *Global and Planetary Change* 66 (1-2):19-33.

Dimopoulou-Rethemiotaki, N. 2004. The harbour of Knossos at Poros-Katsambas. In Cadogan, G., Hatzaki, E., and A. Vasilakis (Eds), *Knossos: palace, city, state*, Proceedings of the Conference for the centenary of Sir Arthur Evans's excavations at Knossos, November 2000, Heraklion, BSA Studies 12:363-380. London.

Erginal, A.E., and B. Öztürk. 2012. Formation environment of the Kumliman beachrock (Gelibolu Peninsula). *Turkish Geographical Review* 57:87-93.

Evans, A. 1928. *The Palace of Minos: a comparative account of the successive stages of the early Cretan civilization as illustrated by the discoveries at Knossos.* London: Macmillan and Co.

Faisse, C., Mathe, V., Bruniaux, G., Labussiere, J., Cavern, J., Jezegou, M.P., Lefevre, D., and C. Sanchez. 2018. Palaeoenvironmental and archaeological records for the reconstruction of the ancient landscape of the Roman harbour of Narbonne (Aude, France). *Quaternary International* 463:124-139.

DOI: 10.1016/j.quaint.2017.03.072

Flaux, C., El-Assal, M., Shaalan, C., Marriner, N., Morhange, C., Torab, M., Goiran, J.P., and J.Y. Empereur. 2017. Geoarchaeology of Portus Mareoticus: Ancient Alexandria's lake harbour (Nile Delta, Egypt). *Journal of Archaeological Science: Reports* 13:669-681.

Flemming, N.C., and P.A. Pirazzoli. 1981. Archeologie des cotes de la Crete. *Dossiers Histoire et Archéologie* 50:66-81.

Furlani, S., Biolchi, S., Cucchi, F., Antonioli, F., Busetti, M., and R. Melis. 2011. Tectonic effects on Late Holocene sea level changes in the Gulf of Trieste (NE Adriatic Sea, Italy). *Quaternary International* 232:144-157.

Galili, E., Sharvit, J., Dahari, U., Bahat-Zilberstein, N., Finkielsztejn, G., Stern, E.J., Kool, R., Kahanov, Y., and B. Rosen. 2002. Akko Port, underwater surveys. *Hadashot Arkheologiyot* 114:12-15.

Giaime, M., Morhange, C., Ontiveros, M.Á.C., Fornós, J.J., Vacchi, M., and N. Marriner. 2017. In search of Pollentia's southern harbour: Geoarchaeological evidence from the bay of Alcúdia (Mallorca, Spain). *Palaeogeography, Palaeoclimatology, Palaeoecology* 466:184-201.

Gifford, J.A., and D.S. Reese. 1995. The physical geology of the western Mesara and Kommos. In Shaw, J.W., and M.C. Shaw (Eds), *Kommos 1: the Kommos Region and Houses of the Minoan Town*, ed. Princeton University Press, 30-90. Princeton.



Goiran, J.Ph., Salomon, F., Mazzini, I., Bravard, J.P., Pleuger, E., Vittori, C., Boetto, G., Christiansen, J., Arnaud, P., Pellegrino, A., Pepe, C., and L. Sadori. 2014. Geoarchaeology confirms location of the ancient harbour basin of Ostia (Italy). *Journal of Archaeological Science* 41:389-398.

DOI : 10.1016/j.jas.2013.08.019

Hadler, H., Vött, A., Koster, B., Mathes-Schmidt, M., Mattern, T., Ntageretzis, A.K., Reicherter, K., and T. Willershäuser. 2013. Multiple Late-Holocene tsunami landfall in the eastern Gulf of Corinth recorded in the palaeotsunami geo-archive at Lechaion, harbour of ancient Corinth (Peloponnese, Greece). *Zeitschrift für Geomorphologie* 57 *Suppl.* 4:139-180.

Hadjidaki, E. 1988. Preliminary report of excavation at the harbour of Phalasarna in west Crete. *American Journal of Archaeology* 92:463-479.

Hardman, A. 2009. A look at the decline and destruction of a Minoan town: Palaikastro. *TOTEM* 17:5-12.

Higgins, C.G. 1980. Nips, notches, and solution of coastal limestone. An overview of the problem with examples from Greece. *Estuarine and Coastal Marine Science* 10:15-30. DOI: 10.1016/S0302-3524(80)80046-6

Hopley, D. 1986. Beachrock as a sea-level indicator. In Van de Plassche ,O. (Ed.) *Sea-level Research: a Manual for the Collection and Evaluation of Data*, ed. Galliard Printers, 157-173. Great Yarmouth, UK.

Jusseret, S., Langohr, Ch., and M. Sintubin. 2013. Tracking earthquake archaeological evidence in Late Minoan IIIB (~1300–1200 B.C.) Crete (Greece): A proof of concept. *Bulletin of the Seismological Society of America* 103 (6): doi: 10.1785/0120130070. DOI: 10.1785/0120130070

Kampouroglou, E. 1989. *Eretria: Palaeogeographic and geomorphological evolution during the Holocene. Relation between natural environment and ancient settlements.* PhD Thesis, National and Kapodistrian University of Athens.

Karkani, A., Evelpidou, N., Giaime, M., Marriner, N., Maroukian, H., and C. Morhange. 2018. Late Holocene palaeogeographical evolution of Paroikia Bay (Paros Island, Greece). *Comptes Rendus Geoscience* 350 (5):202-211.

Keay, S., Earl, G., Hay, S., Kay, S., Ogden, J., and K.D. Strutt. 2009. The role of integrated geophysical survey methods in the assessment of archaeological landscapes: the case of Poitus. Archaeological Prospection 16 (3):154-166.

Kelletat, H. 1997. Mediterranean coastal biogeomorphology: processes, forms and sea-level indicators. In Briand, F., and A. Maldonado (Eds), *Transformations and evolution of the Mediterranean coastline, Bulletin de l'Institut océanographique Monaco, CIESM Science Series* 3 (18):209-226.

Kelletat, H. 2005. Notches. In Schwartz, M.L. (Ed), *Encyclopedia of Coastal Science: Encyclopedia of Earth Sciences Series*, ed. Springer, 728-729. Dordrecht.

Knoblauch, P. 1969. Neuere Untersuchungen an den Hafen von Ägina. *Bonner Jahrbücher* 169:104-116.

Kolaiti, E. 2019. Changes in the anthropogenic environment along the eastern coast of the Peloponnese on the basis of archaeological and morphological indicators of the Late Holocene relative sea level changes. Proposing a geoarchaeological method of approach. PhD Thesis, University of the Peloponnese, available at https://www.didaktorika.gr/eadd/handle/10442/44943>.

Kolaiti, E., and N. Mourtzas. 2016. Upper Holocene sea level changes in the West Saronic Gulf, Greece. *Quaternary International* 401:71-90.

DOI : 10.1016/j.quaint.2015.06.024

Kolaiti, E., and N. Mourtzas. 2020 New insights on the relative sea level changes during the Late Holocene along the coast of Paros Island and the northern Cyclades (Greece). *Annales of Geophysics* 63 (6): OC669, available at https://doi.org/10.4401/ag-8504>. DOI : 10.4401/ag-8504

Kolaiti, E., Mourtzas, N., Kissas, K., Antonioli, F., and K. Lambeck. 2018. New insights into the uplifted Roman harbour at Mavra Litharia (N Peloponnese, Greece) in the geodynamic context of the southern margin of the Corinth Gulf. *Quaternary International* 508:23-35.

Koster, B., Reicherter, K., Vött, A., and C. Grützner. 2011. The evidence of tsunamigenic deposits in the Gulf of Corinth (Greece) with geophysical methods for spatial distribution. Proceedings of the 2nd International Workshop on Active Tectonics, Earthquake Geology. Archaeology and Engineering, Corinth, Greece, *INQUA-IGCP-567*:107-110.

Kraft, J.C., Rapp, G.R., Kayan, I., and J.V. Lucc. 2003. Harbor areas at ancient Troy: sedimentology and geomorphology complement Homer's Iliad. *Geology* 31 (2):163-166.

Macdonald, F.C. 2017. Punctuation in palatial prehistory: earthquakes as the stratigraphical markers of the 18th-15th centuries BC in central Crete. In Jusseret, S., and M. Sintubin (Eds), *Minoan Earthquakes, Breaking the Myth through Interdisciplinarity*, ed. Leuven University Press.

Makrakis, M. 2006. The Saltworks of Elounda, Elounda. *Trimestrial Magazine of the Cultural Association of Elounda* 50:12-25.



Marriner, N., Goiran, J.P., and C. Morhange. 2008. Alexander the Great's tombolos at Tyre and Alexandria, eastern Mediterranean. *Geomorphology* 100:377-400.

Marriner, N., Morhange, C., Flaux, C., and N. Carayon. 2016. Harbors and Ports, Ancient. In Gilbert, A.S. (Ed.), *Encyclopedia of Geoarchaeology*, 382-403.

Mauz, B., Vacchi, M., Green, A., Hoffmann, G., and A. Cooper. 2015. Beachrock: a tool for reconstructing relative sea level in the far-field. *Marine Geology* 362:1-16. DOI: 10.1016/j.marge0.2015.01.009

McCoy, F.W., and G. Heiken. 2000. The Late-Bronze Age explosive eruption of Thera (Santorini), Greece: regional and local effects. In McCoy, F.W., and G. Heiken (Eds) *Volcanic hazards and disasters in human antiquity*, Geological Society of America Special Paper 345:43-70.

Morhange, C., Laborel, J., and A. Hesnard. 2001. Changes of relative sea level during the past 5000 years in the ancient harbor of Marseilles, Southern France. *Palaeogeography, Palaeoclimatology, Palaeoclogy* 166:319-329.

DOI: 10.1016/S0031-0182(00)00215-7

Mourtzas, N.D. 1988. Neotectonic evolution of Messara's Gulf: submerged archaeological constructions and use of the coast during the prehistoric and historic periods. In Marinos, P., and G. Koukis (Eds), *The Engineering Geology of Ancient Works, Monuments and Historical Sites*, ed. Balkema, 1565-1573. Rotterdam.

Mourtzas, N.D. 1990. Vertical tectonic movements of the coast of Eastern Crete during the *Quaternary*. PhD Thesis, NTUA-National Technical University of Athens, available at http://hdl.handle.net/10442/hedi/1400.

Mourtzas, N.D. 2010. Sea level changes along the coasts of Kea island and palaeogeographical coastal reconstruction of archaeological sites. *Bulletin of the Geological Society of Greece* XLIII (1):453-463.

Mourtzas, N. 2012a. Archaeological indicators for sea level change and coastal neotectonic deformation: the submerged roman fish tanks of the gulf of Matala, Crete, Greece. *Journal of Archaeological Science* 39:884-895

DOI: 10.1016/j.jas.2011.10.015

Mourtzas, N. 2012b. Fish tanks of eastern Crete (Greece) as indicators of the Roman sea level. *Journal of Archaeological Science* 39:2392-2408.

Mourtzas, N.D. 2012c. A palaeogeographic reconstruction of the seafront of the ancient city of Delos in relation to Upper Holocene sea level changes in the central Cyclades. *Quaternary International* 250:3-18

DOI: 10.1016/j.quaint.2011.05.017

Mourtzas, N.D., and E. Kolaiti. 2013. Historical coastal evolution of the ancient harbor of Aegina in relation to the Upper Holocene relative sea level changes in the Saronic Gulf, Greece. *Palaeogeography, Palaeoclimatology, Palaeoecology* 392:411-425. DOI: 10.1016/j.palaeo.2013.09.031

Mourtzas, N., and E. Kolaiti. 2017a. Holocene sea level changes and palaeogeographic reconstruction of the Ayia Irini prehistoric settlement (Keos Island, Cyclades archipelago, Greece). In Ghilardi, M., and F. Leandri (Eds), *Géoarchéologie des îles de Méditerranée/Geoarchaeology of the Mediterranean Islands*. ed. CNRS Éditions, 119-135. Paris.

Mourtzas, N., and E. Kolaiti. 2017b. Shoreline reconstruction of the submerged Minoan harbour morphology in the bay of Kato Zakros (Eastern Crete, Greece). *Journal of Archaeological Science: Reports* 12:684-698.

DOI: 10.1016/j.jasrep.2017.03.026

Mourtzas, N., and E. Kolaiti. 2017c. Geoarchaeology of the Roman harbour of Ierapetra (SE Crete, Greece). *Méditerranée*. http://mediterranee.revues.org/7965.

Mourtzas, N., and E. Kolaiti. 2020. Palaeogeographic reconstruction of the Messara Gulf and Matala Bay (Crete, Greece): coastal response to sea level changes during prehistoric and historic times. *Alpine and Mediterranean Quaternary* 33 (1):1-27.

Mourtzas, N.D., and P.G. Marinos. 1994. Upper Holocene sea-level changes: Paleogeographic evolution and its impact on coastal archaeological sites and monuments. *Environmental Geology* 23:1-13.

DOI: 10.1007/BF00773133

Mourtzas, N., Kissas, C., and E. Kolaiti. 2014. Archaeological and geomorphological indicators of the historical sea level changes and the related palaeogeographical reconstruction of the ancient foreharbor of Lechaion, East Corinth Gulf (Greece). *Quaternary International* 332:151-171.

Mourtzas, N., Kolaiti, E., and M. Anzidei. 2016. Vertical land movements and sea level changes along the coast of Crete (Greece) since Late Holocene. *Quaternary International* 401:43-70.

Neumeier, U. 1998. *Le rôle de l'activité microbienne dans la cémentation précoce des beachrocks (sédiments intertidaux)*. PhD Thesis 2994, University of Geneva.

Neumeier, U., Bernier, P., Dalongeville, R., and Ch. Oberlin. 2000. Highlighting Holocene sea-level changes underlined by beachrock features and diagenesis: example from Damnoni (Crete). *Geomorphologie: relief, processes, environment* 4:211-220.



Nur, A., and E. Cline. 2000. Poseidon's horses: plate tectonics and earthquake storms in the Late Bronze Age Aegean and Eastern Mediterranean. *Journal of Archaeological Science* 27:43-63. DOI: 10.1006/jasc.1999.0431

Nur, A., and D. Burgess. 2008. Apocalypse: Earthquakes, Archaeology, and the Wrath of God.

Princeton University Press.

Papadopoulos, G.A. 2011. A Seismic History of Crete: The Hellenic Arc and Trench. Athens: Ocelotos.

Papatheodorou, G., Geraga, M., Christodoulou, D., Iatrou, M., Fakiris, E., Heath, S., and K. Baika. 2014. A Marine Geoarchaeological Survey, Cape Sounion, Greece: Preliminary Results. *Mediterranean Archaeology and Archaeometry* 14 (1):357-371.

Pavlopoulos, K., Triantaphyllou, M., Karkanas, P., Kouli, K., Syrides, G., Vouvalidis, K., Palyvos, N., and Th. Tsourou. 2010. Paleoenvironmental evolution and prehistoric human environment, in the embayment of Palamari (Skyros Island, Greece) during Middle-Late Holocene. *Quaternary International* 216 (1-2): 41-53.

Petropoulos, A., Baziotis, I., Anagnostou, Ch., and N. Evelpidou. 2016. Beachrocks cement characteristics and conditions of formation. Case study Platanias beach, Chania, Greece. *Bulletin of the Geological Society of Greece* 50 (1):458-467. DOI: 10.12681/bgsg.11747

Pirazzoli, P. 1986a. The early Byzantine Tectonic Paroxysm. Zeitschrift für Geomorphologie NF Suppl.-Bd 62:31-49.

Pirazzoli, P.A. 1986b. Marine notches. In Van de Plassche, O. (Ed), *Seal-level Research: a manual for the collection and interpretation of data*. ed. Geo Books, 361-400. Norwich.

Pirazzoli, P.A., Thommeret, J., Thommeret, Y., Laborel, J., and L.F. Montaggioni. 1982. Crustal block movements from Holocene shorelines: Crete and Antikythira (Greece). *Tectonophysics* 86:27-43.

Pirazzoli, P.A., Ausseil-Badie, J., Giresse, P., Hadjidaki, E., and M. Arnold. 1992. Historical environmental changes at Phalasarna Harbor, West Crete. *Geoarchaeology* 7 (4):371-392.

Platon, L. 2004. The Late Minoan Palace of Zakros I: one "Knossos" out of Knossos. In Cadogan, G., Hatzaki, E., and A. Vassilakis (Eds), *Knossos: palace, city, state,* Proceedings of the Conference for the centenary of Sir Arthur Evans's excavations at Knossos, November 2000, Heraklion, BSA Studies 12:381-392. London.

Platon, L. 2010. Kato Zakros. In Cline, E.H. (Ed), *The Oxford Handbook of the Bronze Age Aegean* (ca. 3000-1000 BC), 509-517. Oxford University Press. DOI : 10.1093/0xfordhb/9780199873609.013.0038

Platon, Ν. 1974. Ζάκρος: Το Νέον Μινωικόν Ανάκτορον. Αθήνα: Η εν Αθήναις Αρχαιολογική Εταιρεία [Εκδοτικός Οίκος Ι. Μακρή Α.Ε.].

Plomaritis, T. 1999. *Morphology and Geochemistry of the Beachrocks of Sifnos (Greece)*. MSc Thesis, University of Southampton.

Sakellarakis, I. 2009. Ζώμινθος [Zominthos]. Το Έργον της Αρχαιολογικής Εταιρείας 55 (2008):98-111.

Scranton, R., Shaw, J.W., Ibrahim, L. 1978. *Kenchreai, Eastern port of Corinth: Results of Investigations by the University of Chicago and Indiana University for the American School of Classical Studies at Athens, I. Topography and Architecture.* Leiden: E.J. Brill.

Seeliger, M., Pint, A., Frenzel, P., Feuser, S., Pirson, F., Riedesel, S., and H. Brückner. 2017. Foraminifera as markers of Holocene sea-level fluctuations and water depths of ancient harbours - A case study from the Bay of Elaia (W Turkey). *Palaeogeography, Palaeoclimatology, Palaeoecology* 482:17-29.

Shaw, J.W. 2006. *Kommos: A Minoan harbor town and Greek sanctuary in southern Crete*. New Jersey: Princeton.

Soles, J.S., McCoy, F.W., and R. Suka. 2017. Evidence for three earthquakes at Mochlos in the Neopalatial period, c. 1700-1430 BC. In Jusseret, S., and M. Sintubin (Eds), *Minoan Earthquakes, Breaking the Myth through Interdisciplinarity*, ed. Leuven University Press.

Spratt, T.A.B. 1865. Travels and Researches in Crete, Vol. II. London: John Van Voorst.

Stock, F., Pint, A., Horejs, B., Ladstätter, S., and H. Brückner. 2013. In search of the harbours: New evidence of Late Roman and Byzantine harbours of Ephesus. *Quaternary International* 312:57-69.

Strasser, A., Davaud, E., and Y. Jedoui. 1989. Carbonate cements in Holocene beachrock: example from Bahiret el Biban, southeastern Tunisia. *Sedimentary Geology* 62:89-100.

Turner, J.R. 2005. Beachrock. In Schwartz, M.L. (Ed.), *Encyclopedia of coastal science*, ed. Kluwer Academic Publishers, 183-186. The Netherlands.

Vacchi, M. 2012. *Coastal geomorphology of Lesvos Island: Processes, Late Quaternary evolution and the neotectonic implications.* PhD Thesis, Universita degli Studi di Genova.

Vassilakis, A.Th. 2000. The 147 towns of ancient Crete. Heraklion-Crete: Mystis.

Vousdoukas, M., Velegrakis, A., and T.A. Plomaritis. 2007. Beachrock occurrence, characteristics, formation mechanisms and impacts. *Earth Science Reviews* 85:23-46. DOI : 10.1016/j.earscirev.2007.07.002



List of illustrations



Palaeogeography of Ancient Lasaia (SE Crete, Greece)

	Title	Fig. 1 - Map of the southern coast of central Crete
	Caption	Place and location names as mentioned in the text
	Credits	Source: Evans, 1928
	URL	http://journals.openedition.org/mediterranee/docannexe/image/12549 /img-1.jpg
	File	image/jpeg, 199k
	Title	Fig. 2 - Location map of the bay of Kaloi Limenes and site wind rose diagram
CT1	Caption	Isobaths in metres
	Credits	Credit: Authors
	URL	http://journals.openedition.org/mediterranee/docannexe/image/12549 /img-2.jpg
	File	image/jpeg, 807k
	Title	Fig. 3 - Ancient Lasaia
	Caption	Plan of the seafront as it now stands
	Credits	Credit: Authors
<mark>هر</mark>	URL	http://journals.openedition.org/mediterranee/docannexe/image/12549 /img-3.jpg
	File	image/jpeg, 1003k
	Title	Fig. 4 - Ancient Lasaia and the island of Traphos
-	Caption	Lithographic print depicting the bay of Kaloi Limenes
	Credits	Source : Spratt, 1865
And the second second	URL	http://journals.openedition.org/mediterranee/docannexe/image/12549 /img-4.jpg
	File	image/jpeg, 248k
	Title	Fig. 5 - Detailed mapping of the submerged geomorphological and archaeological sea level indicators with depths below mean sea level (bmsl) in metres
	Credits	Credit: Authors
	URL	http://journals.openedition.org/mediterranee/docannexe/image/12549 /img-5.jpg
	File	image/jpeg, 1.2M
	Title	Fig. 6 - Comparison between the 14C dated marine notches of the westernmost part of Crete, which formed during ten subsidence tectonic events and then uplifted during the tectonic event of $1550 \pm 80 \div 1595 \pm 70$ BP (AD 365 earthquake), and the submerged marine notches and beachrocks of the eastern part of Crete, dated using archaeological sea level indicators
	Caption	The mean depths (bmsl) and dating of the four marine notches and the corresponding beachrock generations of central and eastern Crete are shown on the right half plot. The elevations (amsl) and dating of the uplifted marine tidal notches of western Crete are shown on the upper left plot. The lower left plot indicates the depths (bmsl) of the marine notches of western Crete when the sea level on the entire island was at 1.25 ± 0.05 m bmsl. The yellow arrows indicate the subsidence of the entire island between 4200 ± 90 BP and 1595 ± 70 BP. The green arrow indicates the co-seismic uplift of the western part during the AD 365 earthquake. The red arrows indicate the subsidence of Spili and uplifted by 9 m (after AD 365 earthquake, the western part of Crete (top left) are the locations of the archaeological sea level indicators and the separation of western and eastern part of Crete along the Spili fault zone (modified from Mourtzas and Kolaiti, 2020). BP: for radiocarbon dating, yr bp: years before present (indirect dating).
	Credits	Credit: Authors
	URL	http://journals.openedition.org/mediterranee/docannexe/image/12549 /img-6.jpg
	File	image/jpeg, 950k
	Title	Fig. 7 - Relative sea level curves for western and central and eastern Crete during the Late Holocene

 \odot

Caption	As deduced from beachrock data (blue line) and marine notches data (magenta line). The orange line indicates the subsidence on the NW tip of Crete before the AD 365 uplift, when the marine notch of 1550 ± 80 BP was at 1.25 ± 0.05 m bmsl (after Mourtzas, 2012a, b; Mourtzas <i>et al.</i> , 2016). Error bars indicate time and depth uncertainties. Historical periods and major catastrophic events are also reported. BP: for radiocarbon dating, yr bp: years before present (indirect dating).
URL	http://journals.openedition.org/mediterranee/docannexe/image/12549 /img-7.jpg
File	image/jpeg, 455k
Title	Fig. 8
Caption	(a) Aerial view of ancient Lasaia and the island of Traphos from the SW. (b, c) Views of the Hellenistic-Roman inner breakwater and Traphos from the North. (d, e, f) Underwater views of the Minoan outer breakwater at the SW edge of Traphos island. (g) Underwater view of the submerged Hellenistic inner breakwater. (h) The two submerged tidal notches on the underwater portion of the fault plane on Traphos. (i, j) The tidal notch at 1 m to 1.20 m bmsl on the boulders of the inner breakwater. (k) The submerged younger beachrock generation (IV). (I) The intermediate coarse beachrock (III) that underlies beachrock (IV), west of the inner breakwater.
Credits	Source: Photo a: https://www.tripinview.com/en, photos b, c, d, e, f, g, h, l, j, k, l: Nikos Mourtzas
URL	http://journals.openedition.org/mediterranee/docannexe/image/12549 /img-8.jpg
File	image/jpeg, 1.1M
Title	Fig. 9 - Satellite image of the seafront of ancient Lasaia
Credits	Source : Map data: Image © 2020 Google Earth Pro, European Space Imaging, date of image: 22.07.2015, accessed 15.5.2018
URL	http://journals.openedition.org/mediterranee/docannexe/image/12549 /img-9.jpg
File	image/jpeg, 177k
Title	Fig. 10
Caption	(a) Cross-section of the relatively protected, microtidal, western coast of the strip of land consisting of sand and pebbles. (b) When the sea level was at 4.15 ± 0.30 m bmsl, the beachrock generation (II) was cemented in the intertidal and supratidal zones. (c) A rsl rise of 1.65 m sunk the earliest beachrock generation (II). (d) In the intertidal and supratidal zones of the new sea level at 2.50 ± 0.20 m bmsl, the new beachrock generation (III) was formed. (e) As a result of the constant supply of sediments, a large part of beachrock slab (III) was covered by a layer of sand and pebbles. (f) The sea level rose by 1.30 m and, at the new sea level stand, the Hellenistic inner breakwater was constructed. (g, h) In the intertidal and supratidal zones of the new sea level stand at 1.20 ± 0.10 m bmsl, beachrock (IV) was cemented over beachrock (III), incorporating the boulders of the Hellenistic inner breakwater. The tidal notch at 1.20 m bmsl was incised on the fault plane of Traphos and on the boulders of the inner breakwater. (i) The sea level rose by 0.70 m at 0.55 ± 0.05 m bmsl forming the tidal notch of 0.60 m bmsl on the fault plane of Traphos. (j) After the recent rsl rise by 0.55 m, the sea level shifted to its current stand. The tidal notches and the three beachrock generations submerged below the sea level. The earliest beachrock (II) was eroded and broken into large pieces over time. The depths of the base of the tidal notches and the seaward base of the beachrock generations correspond - with minor deviations - to the mean sea levels of 4.15 ± 0.30 m, 2.50 ± 0.20 m, 1.20 ± 0.10 m and 0.55 ± 0.05 m bmsl, during which they were formed.
Credits	Credit: Authors
URL	http://journals.openedition.org/mediterranee/docannexe/image/12549 /img-10.jpg
File	image/jpeg, 528k
A Title	Fig. 11 - Palaeogeographic reconstruction of the seafront of ancient Lasaia between 1900 BC and 1620 BC

Palaeogeography of Ancient Lasaia (SE Crete, Greece)

	Caption	The sea level was at 4.15 ± 0.30 m below mean sea level (bmsl). The coastal morphology before (a) and after (b) the formation of the earliest beachrock generation (II)
	Credits	Credit: Authors
	URL	http://journals.openedition.org/mediterranee/docannexe/image/12549 /img-11.jpg
	File	image/jpeg, 1.3M
	Title	Fig. 12 - Palaeogeographic reconstruction of the seafront of ancient Lasaia between 1620 BC and 1200 BC
	Caption	The sea level was at 2.50 ± 0.20 m bmsl. The coastal morphology before (a) and after (b) the formation of the intermediate beachrock generation (III)
المل المل	Credits	Credit: Authors
	URL	http://journals.openedition.org/mediterranee/docannexe/image/12549 /img-12.jpg
	File	image/jpeg, 921k
	Title	Fig. 13 - Palaeogeographic reconstruction of the seafront of ancient Lasaia between 1200 BC and 1604 AD
200	Caption	The sea level was at 1.20 ± 0.10 m bmsl. The coastal morphology before (a, b) and after (c) the formation of the intermediate beachrock generation (IV)
	Credits	Credit: Authors
	URL	http://journals.openedition.org/mediterranee/docannexe/image/12549 /img-13.jpg
	File	image/jpeg, 1.1M
	Title	Fig. 14 - Palaeogeographic reconstruction of the seafront of ancient Lasaia after 1604 AD
	Caption	The sea level was at 0.55 ± 0.05 m bmsl
	Credits	Credit: Authors
	URL	http://journals.openedition.org/mediterranee/docannexe/image/12549 /img-14.jpg
	File	image/jpeg, 1.3M

References

Electronic reference

Nikos Mourtzas and Eleni Kolaiti, « Palaeogeography of Ancient Lasaia (SE Crete, Greece) », *Méditerranée* [Online], Paleoenvironment, Geoarchaeology, Historical Geography, Online since 25 May 2021, connection on 17 December 2021. URL : http://journals.openedition.org/mediterranee /12549

About the authors

Nikos Mourtzas

Geologist, PhD NTUA, AKTES NPO, 16 Kefallinias str., GR 15231 Chalandri, Athens, Greece, nikosmourtzas@gmail.com

By this author

Geoarchaeology of the Roman harbour of lerapetra (SE Crete, Greece) [Full text]

Géoarchéologie du port romain d'Ierapetra (Crète sud-orientale, Grèce)

Published in *Méditerranée*, Paleoenvironment, Geoarchaeology, Historical Geography Eleni Kolaiti

Mining Engineer NTUA, PhD, AKTES NPO, Athens, Greece, External Collaborating Researcher of the National Hellenic Research Foundation, 16 Kefallinias str., GR 15231 Chalandri, Athens, Greece, kolaitieleni@gmail.com, ORCHID: 0000-0002-9021-0188

By this author

Geoarchaeology of the Roman harbour of lerapetra (SE Crete, Greece) [Full text] Géoarchéologie du port romain d'Ierapetra (Crète sud-orientale, Grèce) Published in *Méditerranée*, Paleoenvironment, Geoarchaeology, Historical Geography



Copyright

Tous droits réservés

