



Title: GONIO (APSAROS) IN ADJARA: EXCAVATION OF A ROMAN FORT INTERIM REPORT ON THE FIRST SEASON OF THE POLISH–GEORGIAN ARCHAEOLOGICAL EXPEDITION

Author(s): Radosław Karasiewicz-Szczypiorski, Shota Mamuladze, Piotr Jaworski, Marcin Wagner

Journal: Polish Archaeology in the Mediterranean 25

Year: 2016

Pages: 521 - 532

ISSN: 1234-5415 (Print), ISSN 2083-537X (Online)

Publisher: Polish Centre of Mediterranean Archaeology, University of Warsaw (PCMA UW), Wydawnictwa Uniwersytetu Warszawskiego (WUW) www.pcma.uw.edu.pl - www.wuw.pl

ABSTRACT: The Roman fort of Apsaros in Gonio (Adjara, Georgia) still holds answers to many issues connected with the Roman military presence on the Chorokhi river in ancient Colchis. In 2014, a Polish team joined the Georgian expedition to carry out excavation in two sectors directly east of the centrally located principia. The sites were chosen based on a study of the results of geophysical prospection carried out in 2012. Two phases, dated to the early and late Roman periods respectively, were recorded. The early Roman architecture was interpreted as part of the installations and structures of a large bathhouse (*balneae*), including a mosaic floor in one of the rooms. The building was destroyed at least twice, most likely in a catastrophic fire. The article discusses the stratigraphy and the dating of the early Roman *balneae* based on glass artifacts and coins.

KEYWORDS: Georgia, Gonio, Apsaros, Roman army, fort, bath, balneae, glassware

გონიო (აფსაროსი) მდებარეობს აჭრაში. ქართულ-პოლონური არქეოლოგიური ექსპედიციის პირველი სეზონის შუალედური ანგარიში, რომაული ციხის არქეოლოგიური გათხრების შესახებ.

რადოსლავ კარაშევიჩ-შიპიორსკი (ვარსავის უნივერსიტეტი, არქეოლოგიის ინსტიტუტი) და შოთა მამულაძე (გონიო-აფსაროსის არქეოლოგიურ-არქიტექტორული მუზეუმ-ნაკრძალი) პიოტრ იავორსკთან (ვარშავის უნივესრსიტეტი, არქეოლოგიის ინსტიტუტი) და მარცინ ვაგნერთან (ვარშავის უნივერსიტეტი, არქეოლოგიის ინსტიტუტი) ერთად.

აბსტრაქტი: აფსაროსის რომაული ციხე გონიოში (აჭარა, საქართველო) კვლავ პასუხობს ბევრ კითხვას რომელიც დაკავშირებულია რომაულს სამხედრო დასახლებაზე, რომელიც მდებარეობს მდინარე ჭოროხთან, ძველ კოლხეთში. 2014 წელს პოლონელ არქეოლოგთა ჯგუფი შეურთდა ქართულ ექსპედიციას, რათა განეხორციელებინა არქეოლოგიური გათხრები ორ სექტორში პრინციპიის აღმოსავლეთით. უბნები შერჩეულ იქნა გეოფიზიკური შედეგების შესწავლის საფუძველზე, რომელიც 2012 წელს ჩატარდა. დაფიქსირდა ორი ფაზა, რომემლიც დათარიღებულია ადრე და გვიანი რომაული პერიოდით. ადრეული რომაული არქიტექტურა წარმოადგენდა აბანოს, მოზაიკური აბანოს ჩათვლით ერთ-ერთ ოთახში. შენობა დანგრეულ იქნა არანაკლებ ორჯერ, სავარაუდოდ ცეცხლის შედეგად. სტატიაში განხილულია სტატიგრაფია და ადრე რომაული აბანო, მინის, მონეტებისა და არტეფაქტების მიხედვით.

საძიებო სიტყვა: საქართველო, გონიო, აფსაროს, რომაული არმია, ციხე, აბანო, მინის ჭურჭელი.

POLISH CENTRE OF MEDITERRANEAN ARCHAEOLOGY UNIVERSITY OF WARSAW

POLISH ARCHAEOLOGY IN THE MEDITERRANEAN







POLISH ARCHAEOLOGY IN THE MEDITERRANEAN (PAM)

Annual of the Polish Centre of Mediterranean Archaeology, University of Warsaw

Editorial Board
Piotr Bieliński
Krzysztof M. Ciałowicz
Wiktor Andrzej Daszewski
Michał Gawlikowski
Włodzimierz Godlewski
Karol Myśliwiec
Tomasz Waliszewski

International Advisory Board
Jean Charles Balty
Charles Bonnet
Giorgio Buccellati
Stan Hendrickx
Johanna Holaubek

Peer-reviewed by members of the *PAM* committee of independent reviewers. http://www.pcma.uw.edu.pl/en/pam-journal/pam-independent-reviewers/

POLISH ARCHAEOLOGY IN THE MEDITERRANEAN (PAM) Annual of the Polish Centre of Mediterranean Archaeology, University of Warsaw

PAM Editor-in-chief: Iwona Zych

Volume 25: Research

All texts peer-reviewed.

http://www.pcma.uw.edu.pl/en/pam-journal/pam-independent-reviewers/

Assistant editor: Grzegorz Majcherek Peer-reviewing process: Urszula Wicenciak Bibliographic editor: Aleksandra Zych

Language consultation: Agata Czamara, Iwona Zych

Technical editor: Iwona Zych

Digital processing: Ewa Czyżewska-Zalewska

Image processing and copyediting assistance: Ewa Czyżewska-Zalewska, Szymon Maślak,

Marta Momot, Marek Puszkarski, Urszula Wicenciak

Original graphic design: Jerzy Kowalski, updated by Ewa Czyżewska-Zalewska for PCMA

DTP: Ewa Czyżewska-Zalewska

Cover: Terracotta votive mask from Jiyeh/Porphyreon in Lebanon (Photo A. Oleksiak)

ISSN 1234–5415 (Print) original edition ISSN 2083–537X (Online)

- © Polish Centre of Mediterranean Archaeology, University of Warsaw, Warszawa 2016
- © Wydawnictwa Uniwersytetu Warszawskiego, Warszawa 2016

All rights reserved. No part of this publication may be reproduced or transmitted in any form or by any means, electronic or mechanical, including photocopying, recording, or any information storage and retrieval system, without permission in writing from the Polish Centre of Mediterranean Archaeology of the University of Warsaw.

Polish Centre of Mediterranean Archaeology, University of Warsaw 00-497 Warszawa, Poland, ul. Nowy Świat 4 e-mail: pam.pcma@uw.edu.pl www.pcma.uw.edu.pl Orders can be placed c/o Agnieszka Pieńkowska a.pienkowska@uw.edu.pl

University of Warsaw Press 00-497 Warszawa, Poland, ul. Nowy Świat 4 www.wuw.pl; e-mail: wuw@uw.edu.pl Internet Bookshop: www.wuw.pl/ksiegarnia

Printed in Poland

Acknowledgments 10 Abbreviations 11
PAM REPORTS
PCMA field missions and projects in 2014 and 2015 (with Map)15
EGYPT
ALEXANDRIA
Alexandria, Kom el-Dikka. Seasons 2014–2015 <i>Grzegorz Majcherek</i> 33
Appendix: Islamic cemetery at Kom el-Dikka in Alexandria: research in the 2014 and 2015 excavation seasons Emanuela Kulicka
Kom el-Dikka 2014: human bones from Area U Robert Mahler and Urszula Okularczyk 64
Glass finds from Areas U and G at the Kom el-Dikka site in Alexandria (excavations in 2012 and 2013) Renata Kucharczyk
Glazed Ifriqiyyan ceramics from the Hafsid period from the site of Kom el-Dikka in Alexandria Anna Zawadzińska
MAREA
Marea season 2014: excavation in House H1 Dagmara Wielgosz-Rondolino and Mariusz Gwiazda
MARINA EL-ALAMEIN
Preliminary report on Polish excavations at Marina el-Alamein in the 2012–2015 seasons Krzysztof Jakubiak
Research and conservation in Marina el-Alamein in 2014 and 2015 (Polish–Egyptian Conservation mission). Part one: The Southern Bath and central town square Rafal Czerner, Grażyna Bąkowska-Czerner, Wiesław Grzegorek
and Grzegorz Majcherek145

Research and conservation in Marina el-Alamein in 2014 and 2015 (Polish–Egyptian Conservation mission). Part two: The Hellenistic Baths Rafał Czerner, Grażyna Bąkowska-Czerner, Wiesław Grzegorek and Grzegorz Majcherek
Selected conservation projects in Marina el-Alamein in the 2014 and 2015 seasons Marlena Koczorowska, Wojciech Osiak and Piotr Zambrzycki
TELL EL-RETABA
TELL EL-RETABA 2014–2015 Sławomir Rzepka, Jozef Hudec, Łukasz Jarmużek, Veronika Dubcová, Lucia Hulková, Martin Odler, Alena Šefčáková and Piotr Sójka193
TELL EL-FARKHA
Tell el-Farkha: archaeological fieldwork 2014–2015 Marek Chłodnicki and Krzysztof M. Ciałowicz
SAQQARA SAQQARA 2012 AND 2015: INSCRIPTIONS Kamil O. Kuraszkiewicz
NAQLUN DEIR EL-NAQLUN 2014–2015. PRELIMINARY REPORT Włodzimierz Godlewski, Katarzyna Danys and Szymon Maślak
WEST THEBES: ASASIF AND DEIR EL-BAHARI MIDDLE KINGDOM TOMBS OF ASASIF: ARCHAEOLOGICAL ACTIVITIES IN 2015 Patryk Chudzik
Four seasons of documentation in the Main Sanctuary of Amun-Re in the Temple of Hatshepsut at Deir el-Bahari Franciszek Pawlicki 303
BERENIKE ARCHAEOLOGICAL FIELDWORK IN BERENIKE IN 2014 AND 2015: FROM HELLENISTIC ROCK-CUT INSTALLATIONS TO ABANDONED TEMPLE RUINS Iwona Zych, Steven E. Sidebotham, Martin Hense, Joanna K. Rądkowska and Marek Woźniak 315
SUDAN
BANGANARTI AND SELIB
Banganarti and Selib in the 2013/2014 and 2014/2015 seasons Bogdan Żurawski
Appendix 1: Pottery from Selib. Preliminary report (2013/2014 and 2014/2015 seasons)
Aneta Cedro370

Appendix 2: Osteoarchaeological analyses of skeletal material from Selib 1 and Banganarti (2013/2014 and 2014/2015 seasons) Magdalena Bury
EL-DETTI
Early Makuria Research Project: Interim report on the excavation at el-Detti in 2014 and 2015 Mahmoud El-Tayeb, Ewa Czyżewska-Zalewska, Zofia Kowarska and Szymon Lenarczyk
Appendix: Metal objects from the el-Detti cemetery Łukasz Zieliński
Animals from the tumuli in el-Detti in Sudan: from bone remains to studying ritual Urszula Iwaszczuk
KHOR SHAMBAT
Khor Shambat 1: new Neolithic site and cemetery in Omdurman (Sudan Przemysław Bobrowski, Maciej Jórdeczka, Iwona Sobkowiak-Tabaka and Michaela Binder
LEBANON
JIYEH
Conservation and restoration of a votive mask from Jiyeh in Lebanon Anna Tomkowska
Plant remains from Jiyeh/Porphyreon, Lebanon (seasons 2009–2014): preliminary results of archaeobotanical analysis and implications for future research Monika Badura, Ewelina Rzeźnicka, Urszula Wicenciak and Tomasz Waliszewski
IRAQI KURDISTAN
Newcomers and autochthons. Preliminary report on the 2014–2015 survey in the Kurdistan Autonomous Region, Iraq Dorota Ławecka
GEORGIA
GONIO
Gonio (Apsaros) in Adjara: excavation of a Roman fort. Interim reporton the first season of the Polish–Georgian archaeological expedition Radosław Karasiewicz-Szczypiorski and Shota Mamuladze with Piotr Jaworski and Marcin Wagner

Interim report on the Polish–Georgian excavation of a Roma fort in Gonio (Apsaros) in 2014 Shota Mamuladze and Radosław Karasiewicz-Szczypiorski with Tamar Shalikadze, Nargiz Surmanidze and Emzar Kakhidze	
ARMENIA	
METSAMOR	
Metsamor (Armenia): preliminary report on the excavations in 20	13,
2014 AND 2015 Krzysztof Jakubiak, Ashot Piliposyan, Mateusz Iskra and Artavazd Zaqyan	
Appendix: Anthropological examination of burials from Metsa in seasons 2013–2015	MOR
Rusanna Mkrtchyan and Hasmik Simonyan	566
STUDIES	
From circle to rectangle. Evolution of the architectural plan	
in the early Neolithic in the Near East Marcin Białowarczuk	575
Local and imported pottery in the Neolithic Gulf: a new perspective from the site of Bahra 1 in Kuwait Anna Smogorzewska	595
CERAMIC PATCHWORK IN HELLENISTIC TO BYZANTINE PHOENICIA: REGIONALIZATION AND SPECIALIZATION OF VESSEL PRODUCTION Urszula Wicenciak	
Meroitic beadwork: an overview based on finds from Saï in ancient Nubia	(01
Joanna Then-Obłuska	691
Remarks on pottery production, technology and vessel usage in el-Zuma Ewa Czyżewska-Zalewska	725
Trade and faith in Nubian Early Makuria (AD 450–550): macroscopic examination of personal adornments from el-Zuma in Nubia	
Joanna Then-Obłuska	
Pottery from Dongola: a stratigraphic assemblage from unit B.I Katarzyna Danys	
Painted decoration of water jars from Byzantine Athribis in the Egyptian Delta Anna Poludnikiewicz	781
ANNA FOLIARIEWICZ	/ 7 1

Remarks on stone vessels from Islamic layers on Bijan Island Marta Mierzejewska	799	
In search of Nubian master-builders: an architectural drawing from the Cathedral in Faras		
Piotr Makowski	809	
Appendix: Prayer of a young woman Vincent W.J van Gerven Oei	826	
Index of sites	833	
Guidelines for authors	834	
Guide to PCMA Publications	835	

ABBREVIATIONS

AA Archäologischer Anzeiger; Jahrbuch des Deutschen Archäologischen Instituts (Berlin)

ÄA Ägyptologische Abhandlungen (Wiesbaden)

ADAIK Abhandlungen des Deutschen Archäologischen Instituts, Abteilung Kairo

(Glückstadt)

AJA American Journal of Archaeology (New York)

ANM Archéologie du Nil Moyen (Lille)

ASAE Annales du Service des Antiquités de l'Égypte (Cairo)

AV Archäologische Veröffentlichungen, Deutsches Archäologisches Institut, Abteilung

Kairo (Berlin-Mainz am Rhein)

BAAL Bulletin d'archéologie at d'architecture libanaises (Beirut)

BAH Bibliothèque archéologique et historique (Paris)

BAR IS British Archaeology Reports International Series (Oxford)

BASOR Bulletin of the American Schools of Oriental Research (Ann Arbor, MI)

BCH Bulletin de correspondance héllenique (Paris)

BdE Bibliothèque d'étude (Cairo)

BIFAO Bulletin de l'Institut français d'archéologie orientale (Cairo)
BSAA Bulletin de la Société d'archéologie d'Alexandrie (Cairo)
BSFE Bulletin de la Société française d'égyptologie (Paris)

CCE Cahiers de la céramique égyptienne (Cairo)

CdE Chronique d'Égypte (Brussels)

CRIPEL Cahiers de recherches de l'Institut de papyrologie et égyptologie de Lille (Lille)

DBMNT Database of Medieval Nubian Texts (www.dbmnt.uw.edu.pl)

EtTrav Études et travaux (Warsaw)

FIFAO Fouilles de l'Institut français d'archéologie orientale (Cairo)
GAMAR Gdańsk Archaeological Museum African Reports (Gdańsk)

GM Göttinger Miszellen (Göttingen)

JARCE Journal of the American Research Center in Egypt (Boston et al.)

JEA Journal of Egyptian Archaeology (London)
JGS Journal of Glass Studies (Corning, NY)
JJP Journal of Juristic Papyrology (Warsaw)

MDAIK Mitteilungen des Deutschen Archäologischen Instituts, Abteilung Kairo (Wiesbaden)

OBO Orbis Biblicus et Orientalis (Freiburg-Göttingen)

OIP Oriental Institute Publications (Chicago)
OLA Orientalia lovaniensia analecta (Louvain)

PAM Polish Archaeology in the Mediterranean (Warsaw) SAOC Studies in Ancient Oriental Civilisation (Chicago)

WVDOG Wissenschaftliche Veröffentlichungen der deutschen Orient-Gesellschaft (Berlin-

Leipzig)

GONIO (APSAROS) IN ADJARA: EXCAVATION OF A ROMAN FORT

INTERIM REPORT ON THE FIRST SEASON OF THE POLISH-GEORGIAN ARCHAEOLOGICAL EXPEDITION

Radosław Karasiewicz-Szczypiorski¹ and Shota Mamuladze² with Piotr Jaworski³ and Marcin Wagner⁴

^{1,3,4} Institute of Archaeology, University of Warsaw, ² Gonio-Apsarus Archaeological--Architectural Museum Reserve

Abstract: The Roman fort of Apsaros in Gonio (Adjara, Georgia) still holds answers to many issues connected with the Roman military presence on the Chorokhi river in ancient Colchis. In 2014, a Polish team joined the Georgian expedition to carry out excavation in two sectors diretly east of the centrally located principia. The sites were chosen based on a study of the results of geophysical prospection carried out in 2012. Two phases, dated to the early and late Roman periods respectively, were recorded. The early Roman architecture was interpreted as part of the installations and structures of a large bathhouse (*balneae*), including a mosaic floor in one of the rooms. The building was destroyed at least twice, most likely in a catastrophic fire. The article discusses the stratigraphy and the dating of the early Roman *balneae* based on glass artifacts and coins.

Keywords: Georgia, Gonio, Apsaros, Roman army, fort, bath, balneae, glassware

Apsaros is a known and well published site (Plontke-Lüning 2003; Kakhidze 2008), not the least the remains of ancient Roman fortifications (Geyer and Mamuladze 2002; Khalvashi 2002: Fig. I; Geyer 2003: Pls 2, 3, 5; Kakhidze and Mamuladze 2004: Figs 1–3, 9, 10; Kakhidze 2008: Figs 3, 10–12). Even so, many questions remain concerning Roman military presence on the Chorokhi river (see Karasiewicz-Szczypiorski and Kakhidze 2015). Aiming to address some of these issues, a Polish–Georgian team directed by Prof. Shota Mamuladze

from the Gonio-Apsarus Archaeological-Architectural Museum Reserve (Batumi, Georgia) and Dr. Radosław Karasiewicz-Szczypiorski from Institute of Archaeology and Polish Centre of Mediterranean Archaeology, University of Warsaw, opened test trenches in July 2014. Two areas (marked as 4 and 5 on the plan) were selected based on an analysis of the results of a geophysical survey carried out in 2012 by Prof. Krzysztof Misiewicz from the University of Warsaw (Misiewicz and Karasiewicz-Szczypiorski 2013) [Fig. 1].

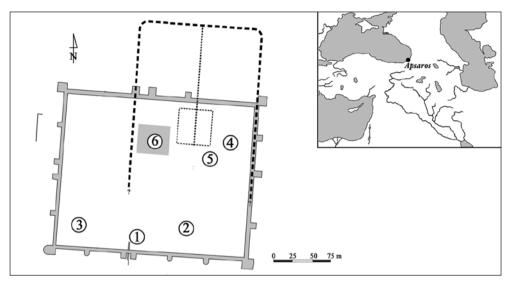


Fig. 1. The site of the Roman fort at Gonio (Apsaros): location of trenches in sectors 4 and 5 excavated by the Polish–Georgian team in 2014 (trenches in sectors 1, 2 and 3 excavated by the Georgian team, see Mamuladze et al. 2016, in this volume): I – southern gate forefront; 2 – southeastern sector; 3 – southwestern sector; 4 – eastern trench (NO 11, Squares 89, 90, 99, 100); 5 – western trench (NO 01, Squares 95, 96, 97); 6 – location of the principia ("central trench"); dashed line marks the presumed area of the early fort. Inset, map showing the general location of the site (After Geyer 2003; adaptation R. Karasiewicz-Szczypiorski; drawing J. Kaniszewski; inset map K. Misiewicz)

Team

Dates of work: 28 June-26 July 2014

Co-directors: Prof. Shota Mamuladze (Gonio-Apsarus Museum and Sanctuary, Batumi, Georgia) and Dr. Radosław Karasiewicz-Szczypiorski (Institute of Archaeology, University of Warsaw)

Archaeologists: Maciej Czapski (independent), Viacheslav Gerasimov (Institute of Archaeology, University of Warsaw), Jakub Kaniszewski (independent), Maciej Marciniak (PhD candidate, Faculty of History, University of Warsaw), Ewelina Mizak (independent), Karolina Trusz (independent), Agata Trzop-Szczypiorska (volunteer)

Student-trainees: Dominika Gawęda, Krystyna Kania, Oskar Kubrak, Dorota Krzyżaniak, Ilona Nowak, Katarzyna Prystupa, Paulina Stachowicz, Patrycja Śpiołek, Daria Trzos, Anna Zydler (all Institute of Archaeology, University of Warsaw)

Volunteers: Laura Czebotar, Henryk Kaźmierczak, Ignacy Krzyszczak, Katarzyna Langenegger

Acknowledgments

The Gonio-Apsarus Archaeological-Architectural Museum Reserve of the Cultural Heritage Preservation Agency of Adjara, Georgia, partners the Polish Centre of Mediterranean Archaeology and the Institute of Archaeology of the University of Warsaw on this project. Special thanks to the Rainbow travel agency for help in organizing transfers for team members.

EASTERN TRENCH

The eastern trench (Sector NO 11, Squares 89, 90, 99, 100, marked as 4 in *Fig. 1*) was situated closer to the eastern defence wall of the fort. It started out 4 m by 8 m and was subsequently extended. The area that was excavated in the end was 56 m² big.

The area was heavily pitted by digging in Ottoman times, which affected the architectural remains found directly under the topsoil. Excavation led to distinguishing two architectural phases: the first from the early Roman period, the second from late Roman times.

Phase 1 remains comprise the foundations of a room (or rooms) that are hardly identifiable in terms of layout. They consist of two courses of irregular chunks of stone, laid without mortar in a sandy substrate that represents undisturbed subsoil. Later building activities are responsible for the

poor preservation of these remains. The foundations are dated generally to the first centuries AD.

A collapsed roof with fragments of ceramic roofing tiles (tegulae) was recorded in a section of the excavated trench. Remains consisted of charred wood and a collection of iron nails which had once secured the tiles [Fig. 2]. Belonging to this phase were two ceramic water pipes present in the northern section and in the southeastern corner of the trench [Fig. 3:1,2]. The pipelines were cut through by a Phase-2 building constructed in this area.

Phase 2 appears to be related to the late Roman period. The foundations from this phase corresponded to clear magnetic anomalies identified on a map of the area. Upon verification they could be interpreted as a rectangular building with two rows of



Fig. 2. Remains of a collapsed roof with fragments of roofing tiles in the eastern trench, view from the west (Photo A. Trzop-Szczypiorska)

squared rooms and a central corridor. The northwestern corner room [marked as 3 in *Fig. 3*] strongly resembles in plan and dimensions Byzantine barracks, known from excavations in the southwestern part of the fort (Kakhidze 2008: Fig. 11), and it may well have been a barrack of this kind.

No accumulations connected with Phase 2 usage were recorded. An archi-

tectural analysis of the north wall of the room, which was at the same time the external wall of the building, led to the conclusion that the building was refurbished at least once during its use. A new entrance seems to have been opened in the north wall. The remaining part of the wall was thickened from the outside as far as the corner of the building and was additionally




Fig. 3. Eastern trench at Gonio (Apsaros): 1, 2 – remains of two ceramic water pipes; 3 – northwestern corner room of the presumed Byzantine barracks (Photo E. Mizak; digitizing J. Kaniszewski)

reinforced with a layer of stone bonded in lime mortar.

In both phases the structures were founded on undisturbed sandy subsoil, requiring the foundations to be shallow but very wide (more than 1 m). The sandy deposit is a coastal dune. Extremely fragile thick-walled pottery and characteristic ceramic "stakes" indicated the presence of a settlement from the Early Iron Age.

WESTERN TRENCH

The western trench (Sector NO 01, Squares 95, 96, 97, marked as 5 in *Fig. 1*) was located more or less midway between the eastern defence wall of the fort and the area where the *principia* were discovered (see Plontke-Lüning and Geyer 2003: 31; Kakhidze 2008: 319, Fig. 12; Kakhidze and Mamuladze 2014: 161). Its initial size was also 4 m by 8 m, and its longer axis was aligned N–S. It was extended 4 m to the south, reaching a total surface area of 48 m².

Architectural remains were discovered on a deeper level than in the eastern trench, about 0.50 m below the surface; in places, the excavated depth in the trench reached 1.50 m. Investigations had to be stopped frequently because of the remains of a Roman building discovered there previously. Two phases of architectural remains were identified, dated similarly as in the eastern trench to the early and late Roman periods.


Remains from the early Roman phase (Phase 1) were found at the depth between 1.00 m and 1.50 m below ground surface. A fragment of floor, laid with rectangular ceramic tiles either 19 cm or 26 cm square and 4.5 cm thick, was discovered in the northern part of the trench (marked as 1 in *Fig. 4*). A water runoff channel with the bottom made of bricks lined the south-

ern edge of the floor (the other edges of the floor were outside the excavated area). Farther off to the south, remains of a pool with walls made of rubble stone were found. The bottom and the walls of the pool were waterproofed with hydraulic mortar. The western edge of this container and parts of its northern and southern borders were identified within the borders of the trench (marked as 2 in *Fig. 4*); irs actual size was traced on the geophysical map and could be reconstructed as 6 m by 7 m.

A corner of a room was discovered to the south of the pool in the southern part of the trench. Its floor was paved with a mosaic (marked as 3 in *Fig. 4*), made of irregular tesserae, mainly grey, yellow and brown, forming an unpatterned composition [*Fig. 5*]. The room extended to the east and south. Part of the west wall of the room, with the mosaic, and part of the wall between this room and the pool (within the borders of the trench) were destroyed by Ottoman-period pits.

Architectural analysis of the remains suggested an identification with a large balneae or bath. Based on the geophysical results, the complex of the baths may be estimated at more than 1100 m². The units from north to south can be interpreted as an apodyterium and a pool in the frigidarium. Nothing can be said about the function of the room with the floor mosaic.

The excavated remains of two layers of roofing tiles imply that the building was destroyed at least twice. Other evidence shows that it was repaired at least once, and it was then that the presumed apodyterium went out of use. A layer below the brick floor, containing an abundance of gravel, could be interpreted as a hardened



street surface. The presence of a street here had been suggested by the geophysical results. The remaining rooms (with pool and with mosaic floor) were still in use.

Glass finds from the drainage channel have dated the phase to the 1st/2nd century AD (see below), linking it to the early stages of Roman presence in this area.

In Phase 2, the area seems to have been largely abandoned. Excavations revealed one section of a N–S wall above the remains of the pool (marked as 4 in *Fig. 4*), connected possibly with a room that stretches to the east of the present trench. Since this wall is founded on a much higher level, it is likely that it belonged to a building from the late Roman period.

DISCUSSION OF STRATIGRAPHY

A complex sequence of layers was associated with the architectural remains discovered in the western trench (Sector NO 01, Square 97) [Fig. 6]. The excavated rooms of the bathhouse were built evidently in one go. Two separate levels of rubble containing broken roofing tiles indicated that the balneae was destroyed at least twice, once in a conflagration.

The bath originally included the room with a floor made of ceramic tiles and a drain running along the south wall which separated it from the pool. With time this room went out of use. Layers 8

Fig. 4. Remains of a balneae in the western trench: 1 – apodyterium(?) and channel draining water from a neighboring pool; 2 – part of a pool in the frigidarium; 3 – corner of an unidentified room with mosaic floor; 4 – fragment of a wall belonging to a Byzantine structure (Photo E. Mizak; digitizing J. Kaniszewski)





Fig. 5. Fragment of a mosaic floor after discovery, view from the south (Photo E. Mizak)

Fig. 6. Sector NO 01 (Square 97): top, eastern section; bottom, western section (Drawing and digitizing M. Marciniak)

- 1-2 topsoil down to the lowest reach of human interference in modern times
- 3 tentative street surface with abundant gravel
- 4 wall remains from Phase 2
- 5 layer of pure clay (from the upper parts of the bath wall), Phase 1 after repairs
- 6 fill layer (rubble) related to layer 5 (Phase 1), second level of destruction
- 7 street surface with gravel, from after the first destruction and subsequent reconstruction of the *balneae*
- 8- stone rubble and charcoal, corresponding to the first destruction of the bath (Phase 1)
- 9 layer with fine charcoal above paved tile floor
- 9a fill of channel draining water from the pool in the frigidarium
- 10 floor of ceramic tiles
- 11 bedding layer of coarse-grained pure sand
- 12 bottom of channel paved with ceramic tiles (only in the western trench)
- 13 channel walls of rubble stone
- 14 stone block with openings (reused aqueduct connector made of ceramic pipes)
- 15 ceramic pipe draining water to the channel



- 16 remains of wall separating room with paved floor (apodyterium) from pool (frigidarium)
- 17 presumed edge of the *balneae* after reconstruction and installation of a paved floor
- 18 layer of hydraulic mortar inside the pool

and 9 attest to the destruction (intentional dismantling?) of the walls. These layers are deposited not only above the ceramic tiles and the channel, but also on top of the remains of the northern face of the wall which separated the room from the pool in the adjacent room. They also filled part of the channel, indicating that some of the building materials, like the stone covering of the drain and some of the ceramic tiles, were salvaged from the room after it had been abandoned.

A gravel street surface (layer 7) was introduced on top of the leveled ground (layer 8). The presence of a street running on the northern side of the *balneae* was suggested by the results of the geophysical survey. Superimposed on this street surface

and the reconstructed (thinner) north wall of the pool were layers related to the next and final destruction of the bath (layers 5 and 6). A layer of pure clay (layer 5) may have come from the upper parts of the external (north) wall of the bath, which was made of raw clay on a wooden frame. This destruction layer also filled the interior of the pool in Square 96.

Layer 3 covers the ruins of the bath and the layers related to the two-stage destruction of this structure and to later buildings (Phase 2). Judging by the gravel in it, which is similarly abundant as in layer 7, it may be the vestige of another (wider?) street. Layer 3, as is the case of the wall from Phase 2 (Square 96), was preserved all the way up to the bottom of the topsoil.

CONTEXT AND INTERPRETATION OF THE ARTIFACTS

COINS

Two bronze Roman coins were found in layer 3 in Square 97. One was illegible (except for a laurel wreath observed on the reverse), while the other one, although worn, shows the bust of a man on the obverse. It may have been produced in one of the Oriental mints (Antioch?), in the reign of Vespasian.

GLASS

Glass vessel fragments were found in abundance in the western trench, mostly in Square 97 (126 inventory items), compared to just 14 finds from the eastern trench. The glass was mainly of a natural color (pale green, green or bluish-green). Only a small percentage was made of colorless glass or colorless glass with a yellowish tinge. The vessels coming from the baths, including the room with the ceramic

floor (in Phase 1), were mostly fragments of balsamaria/unguentaria (Isings 1957: Forms 27 and 28a,b) (compare Kakhidze and Shalikadze 2009: 70–71). They were discovered in the fill of the channel (layer 9a, Inv. Nos 316–318) [Fig. 7 top] and above the floor of ceramic tiles (layer 9, Inv. Nos 224, 225, 229, 231, 238) [Fig. 7 center]. They were also found in layer 8, which corresponds to the first destruction of the balneae (Inv. Nos 246, 253, 292, 293, 295–297, 300) [Fig. 7 bottom]. The finds in these layers formed apparent clusters.

Balsamaria [Fig. 8: Inv. Nos 184, 201, 212] were still found in layer 3 from the time when the bath was already abandoned and dismantled (the two worn Roman coins also originated from this layer). The assemblage also included the feet of bottles or goblets (probably Isings Form 34), which are barely present in the deeper layers

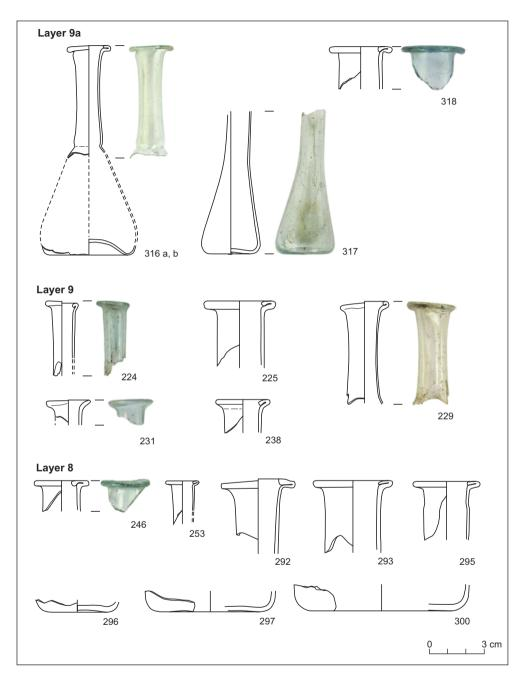


Fig. 7. Glasses from the western trench, Phase 1 (functioning and first destruction of the bath) (Photos A. Trzop-Szczypiorska; drawing and digitizing M. Wagner)

529

[see Fig. 8: Inv. Nos 50, 155, 169, 176, 182]. These, however, did not form any clusters and were more uniformly spread throughout layer 3.

NAILS

Iron nails dominated the assemblage of finds from the eastern trench, associated for the most part with a layer of ceramic roofing tiles, which was identified as the roof of the earlier building phase (Phase 1). The nails are rectangular in section and they can be classified into two major groups: large and small nails. The small nails survived usually as heads, the shanks being merely a few millimeters long, up to 1 cm in some instances. The large nails could have been 10 or even 12 cm long initially. One nail, considerably larger than the oth-

ers, must have been more than 20 cm long. It may have been used to join construction beams of the roof or of the walls.

Most of the nails were found in the fill of broken roofing tiles and charred fragments of wood, while two of the small nails were discovered in an opening of a ceramic tile. The conclusion is that they were used in roof construction. The large nails were used almost certainly to attach laths (horizontal slats) to the chevrons. The roofing tiles were then placed on the laths. The small nails were used to fix ceramic tiles to the wooden structure of the roof. The thickness of the surviving fragments of the *tegulae*-type roofing tiles is about 2 cm, which leads to the assumption that the original length of the small nails was not less than 4-5 cm.

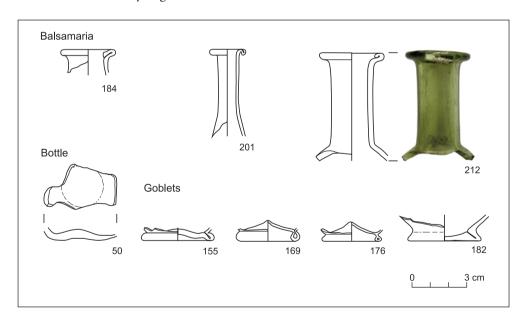


Fig. 8. Glasses from the western trench, layer 3 after the abandonment of the bath (Photo A. Trzop-Szczypiorska; drawing and digitizing M. Wagner)

CONCLUSIONS

Remains of buildings from the early Roman and late Roman periods, as well as pits from the Ottoman period (17th-19th century), were discovered in both trenches. In the case of architectural finds from the first centuries AD, two levels of destruction were recorded in the western trench (Sector NO 01) and one with collapsed roofing tiles in the eastern trench (Sector NO 11). In all probability, this one-time destruction of the eastern section of the complex should be related in time to the first (earlier) level of destruction in the western segment. In both places this layer is accompanied by traces of burning and charcoal. Taking into consideration the location of the discussed trenches on the site, one can assume that the finds attest to a fire that consumed a major part of the earliest stone buildings of the fort. Several structures were apparently not reconstructed afterwards (in the eastern trench).

Architectural remains from the late Roman period are superimposed on the early remains, although no precise chronology can be established for them at the present stage of research. In the western trench, they comprise a section of wall with no traces of repair and in the eastern trench the remains of a corner room in the building of the presumed barracks, which was apparently renovated at least once.

Dr. Radosław Karasiewicz-Szczypiorski Institute of Archaeology, University of Warsaw 00-927 Warsaw, Poland, ul. Krakowskie Przedmieście 26/28 radosław.szczypiorski@gmail.com

Prof. Shota Mamuladze Gonio-Apsarus Archaeological-Architectural Museum Reserve 6216, village Tsikhisdziti, Kobuleti Municipality shota.mamuladze@bsu.edu.ge

Dr. Piotr Jaworski Institute of Archaeology, University of Warsaw 00-927 Warsaw, Poland, ul. Krakowskie Przedmieście 26/28 stefan.benito@wp.pl

Marcin Wagner Institute of Archaeology, University of Warsaw 00-927 Warsaw, Poland, ul. Krakowskie Przedmieście 26/28 m.wagner@uw.edu.pl

REFERENCES

Geyer, A. (ed.). (2003). Neue Forschungen in Apsaros (2000–2002) [=Jenaer Forschungen in Georgien 1]. Tbilisi: Logos

Geyer, A. and Mamuladze, S. (eds). (2002). Gonio-Apsaros III. Erster vorläufiger Bericht: Arbeiten im Jahre 2000. Tbilisi: Logos

53
-

- Isings, C. (1957). Roman glass from dated finds [=Archaeologica Traiectina 2]. Groningen: J.B. Wolters
- Kakhidze, E. (2008). Apsaros: A Roman fort in southwestern Georgia. In P.G. Bilde and J.H. Petersen (eds), *Meetings of cultures in the Black Sea region: Between conflict and coexistence* [=Black Sea Studies 8] (pp. 303–332). Aarhus: Aarhus University Press
- Kakhidze, A. and Mamuladze, S. (2004). Samkhret karibchisa da abanotubnis teritoriaze 1995–1999 cc carmoebuli kvlevadziebis umtavresi shedegebi [The basic results of studies carried out on the territory of southern gate and baths]. *Gonio-Apsarus*, 4, 4–71 [in Georgian]
- Kakhidze, E. and Mamuladze, S. (2014). Architecture of the fort of Apsarus. In M. Iacob (ed.), Roman art and civilization: A common language in antiquity. Catalogue of the itinerant exhibition (pp. 159–161). Tulcea: Tulcea County Council
- Kakhidze, A. and Shalikadze, T. (2009). *Pichvnari* IV. *Glassware from the southwestern littoral of Georgia* [=Gonio-Apsarus 9]. Batumi: Archaeological Museum
- Karasiewicz-Szczypiorski, R. and Kakhidze, E. (2015). The Roman fort "Apsaros" in Gonio early phase. New discoveries and perspectives for investigations. *Pro Georgia. Journal of Kartvelological Studies*, 25, 179–198
- Khalvashi, M. (2002). Arbeiten im Zentralbereich der Festung. In A. Geyer and S. Mamuladze (eds), *Gonio-Apsaros* III. *Erster vorläufiger Bericht: Arbeiten im Jahre 2000* (pp. 134–167). Tbilisi: Logos
- Mamuladze, S., Karasiewicz-Szczypiorski, R., Shalikadze, T., Surmanidze, N., and Kakhidze, E. (2016). Interim report on the Polish–Georgian excavation of a Roman fort in Gonio (Apsaros) in 2014. *PAM*, 25, 533–552
- Misiewicz, K. and Karasiewicz-Szczypiorski, R. (2013). Gonio (Georgia). Non-invasive surveys of the Roman fort of Apsaros 2012 season. *Światowit*, 10 (51) Fasc. A, 117–121
- Plontke-Lüning, A. (2003). Quellen und Geschichte. In A. Geyer (ed.), Neue Forschungen in Apsaros (2000–2002) [= Jenaer Forschungen in Georgien 1] (pp. 7–16). Tbilisi: Logos
- Plontke-Lüning, A. and Geyer, A. (2003). Archäologische und naturwissenschaftliche Arbeiten in Apsaros in den Jahren 2000 bis 2002. In A. Geyer (ed.), *Neue Forschungen in Apsaros (2000–2002)* [=*Jenaer Forschungen in Georgien* 1] (pp. 17–34). Tbilisi: Logos

POLISH ARCHAEOLOGY IN THE MEDITERRANEAN

Published annually since 1990

PAM XXV Research

REPORTS

Fieldwork projects carried out by PCMA teams in the Ancient Near East and Africa

- scope: archaeological, geophysical, restoration and study work
- areas of interest: Egypt, Sudan, Cyprus, Syria, Lebanon, Jordan, Georgia, Armenia, Iraq, Kuwait, Saudi Arabia, Oman
- timespan: ten millennia from prehistory and protohistory through the medieval period

STUDIES

- archaeological, architectural and material research within the fields of study covered by PCMA fieldwork

Available as full texts on-line at www.pcma.uw.edu.pl PAM volumes 17 to the present available on-line from www.ceeol.com

Information and orders:

www.pcma.uw.edu.pl pcma@uw.edu.pl pam.pcma@uw.edu.pl

www.wuw.pl/ksiegarnia





POLISH CENTRE OF MEDITERRANEAN ARCHAEOLOGY UNIVERSITY OF WARSAW

POLISH ARCHAEOLOGY IN THE MEDITERRANEAN



